



LAND CONSERVATION COMMITTEE Wednesday August 4, 2021, 7:15 P.M. USDA Service Center, 440 N US Hwy 14, Janesville 53546 CALL: 1-312-626-6799 Meeting ID: 828 9739 3093 Passcode: 736737

Join Zoom Meeting https://us02web.zoom.us/j/82897393093?pwd=YVIwQzJISkJ4S3dyeGdxZFd1NWZodz09

Meeting ID: 828 9739 3093 Passcode: 736737 One tap mobile +19292056099,,82897393093#,,,,\*736737# US (New York) +13017158592,,82897393093#,,,,\*736737# US (Washington DC)

If you are interested in providing public comments on items on this agenda, you must submit your comments by noon on Tuesday, August 3, 2021. To submit a public comment use the following email: andrew.baker@co.rock.wi.us

#### Join from a telephone:

- On your phone, dial the phone number provided above
- Enter the meeting ID number when prompted, using your dial-pad.
- Please note that long-distance charges may apply. This is not a toll-free number.
- Supervisors: Please identify yourself by name
- > Please mute your phone when you are not speaking to minimize background noises
- > We are new at holding meetings this way, so please be patient

Instructions for the hearing impaired -

https://support.zoom.us/hc/en-us/articles/207279736-Getting-started-with-closed-captioning

## AMENDED 7/29/2021 \*\*ADDED ZOOM OPTION and ITEM 9

#### LAND CONSERVATION COMMITTEE Wednesday August 4, 2021, 7:15 P.M. USDA Service Center, 440 N US Hwy 14, Janesville 53546 Or VIA ZOOM

#### AGENDA

- 1. Call Meeting to Order
- 2. Approval of Agenda
- 3. Approval of Minutes July 7, 2021 Meeting
- 4. Citizen Participation, Communications, and Announcements
  - A. New Department Facebook Page
- 5. Review Bills Paid
- 6. **Action Item:** Request for Erosion Control and Storm Water Management Six Month Permit Extension (In Advance Due to Project Scope)

A. ECSW 2020-18: Wisconsin Power and Light – North Rock Solar

- 7. Informational Item: 2022 Proposed Budget Summary
- 8. Informational Item: 2020 Yahara WINS Annual Report
- 9. \*Discussion Item: Blackhawk Creek near Emerald Grove
- 10. **Action Item.** Land and Water Resource Management Program: Approval of 2021 Cost Share Agreements
- 11. **Informational Item.** Purchase of Agricultural Conservation Easement Updates
- 12. Adjourn



#### MINUTES

#### ROCK COUNTY LAND CONSERVATION COMMITTEE Wednesday July 7, 2021, 7:15 P.M. USDA Service Center, 440 N Hwy 14 and Virtual via Zoom

1. **Call to Order:** Chair Bostwick called the meeting to order at 7:18 pm.

**Committee Members Present:** Stephanie Aegerter, Rich Bostwick, Wes Davis, Mike Mulligan, James Quade, Genia Stevens (via Zoom) and Alan Sweeney.

Committee Members Excused: None

Others Present: Ashley Roscoe, Andrew Baker

- 2. **Approval of Agenda:** Chair Bostwick asked the Committee to move item 7 below item 9 to accommodate Supervisor Richard, who is not yet in attendance. Supervisor Sweeney moved to approve the agenda as amended, seconded by Supervisor Davis. **Motion carried unanimously.**
- 3. **Approval of Minutes June 2, 2021 LCC meeting.** Supervisor Davis noted a type in the title of item 6, should be "share" rather than "shore." Supervisor Sweeney moved the approval of the minutes as amended, seconded by Mr. Quade. **Motion carried unanimously.**
- 4. **Citizen Participation, Communications, and Announcements.** Andrew gave a summary of the recent Clean Sweep events.
- 5. Review Bills Paid: Supervisor Davis asked about the payments to Richard and Margaret Gunn. Andrew responded that the payment was for a cost-share contract for Nutrient Management Planning. The costs are 100% reimbursed by DATCP as part of the annual Land and Water Resource Management (LWRM) Grant program. Considering the amount is over \$10,000, it was already authorized by County Board via resolution. Supervisor Aegerter asked about the bill to Adams publishing for Clean Sweep Advertising (\$755). Curious as to what that gets us in terms of advertising and is it worth it. Andrew will check with staff to see if there if the survey conducted still includes a question about how a person heard about the program.
- 6. **Introduction of New Conservation Specialist II.** Ashley Roscoe introduced herself to the LCC. Ashley was hired for the new position created as part of the 2021 budget. Ashley has been an intern for the last few years working on a culvert inventory and recently graduated from Whitewater. She has a background in Environmental Sciences and GIS. She will be working on a variety of task in the Department to gain experience, including being the lead for public education and outreach.
- 8 **Action Item.** Land and Water Resource Management Program: Approval of 2021 Cost Share Agreements
  - LR-009.21 Atkinson Farms Critical Area Stabilization

Supervisor Mulligan made a motion to approve the Cost Share Agreement, seconded by Supervisor Aegerter. **Motion carried unanimously.** 

• LR-010.21 – Judith H Stewart.

Mr. Quade made a motion to approve the Cost Share Agreement, seconded by Supervisor Mulligan. **Motion carried unanimously.** 

#### 9. Informational Item: Purchase of Agricultural Conservation Easement

2020 Application Update: Andrew noted that acquisition is proceeding on the applications approved in 2020. Appraisals have been completed and resulted in values less than estimated.

As noted at the June meeting, the NRCS has recently determine that property previously approved for acquisition in another County has since been deemed ineligible. Therefore, the NRCS has asked if the County would be interested in proceeding with the Conway property, which was our #3 application submitted. Considering the lower values determined on the Watson and Vanthournout appraisals, there may be enough money available to fund the Conway property at the full 75%. Final value will be determined by the appraisal.

The 2021 application cycle will be starting soon. There are many applications from last year that will be renewed for 2021. The program remains very popular despite limited federal resources for funding.

7. **Action Item.** *Resolution* Directing Rock County Staff to Explore the Feasibility of Creating Programs to Address Nitrate Mitigation in Rock County's Ground Water (Previously tabled by Land Conservation Committee pending possible recommendation from Nitrate Work Group).

(Supervisor Rick Richard was unable to attend the meeting due to the fact that the Health Board met at the same time.) Andrew explained that the Resolution was previously discussed by the LCC but then tabled pending a review and recommendation by the Ground Water Nitrate Workgroup. That discussion and favorable recommendation occurred in early June. In that process, as underlined in the Resolution in the packet, the Group added American Rescue Plan Act funds as a possible funding source (in addition to Sales Tax revenue) and extend the due date to December 1, 2021. It was discussed that the intention of this Resolution is to look for short-term solutions/treatment for high nitrate levels, which would be a compliment to the long-term efforts for nitrate reduction that the Workgroup is considering. Possible County funding would be considered for further education, testing and treatment for qualified property owners. Andrew noted the Resolution would be acted upon by the Health Board (same night) and the Planning and Development Committee on Thursday morning before the County Board meeting Thursday night.

Supervisor Davis made a motion to approve the Resolution, seconded by Supervisor Mulligan. **Motion carried unanimously.** 

- 10. **Semi-Annual Report.** And rew reported that no staff member attending training or had travel expenses which exceeded \$1,000 in the first half of 2021.
- 11. **Adjourn:** Mr. Quade made a motion to adjourn at 8:00 pm, seconded by Supervisor Sweeney. Motion carried unanimously.

Respectfully Submitted,

Andrew Baker Director

Minutes are not official until adopted by the Land Conservation Committee. G: office/lcc/lcc2020/M07072021



2020 Annual Report

2



#### **ABOUT YAHARA WINS**

The Yahara Watershed Improvement Network, known as Yahara WINS, is a longterm initiative to achieve clean water goals for the Yahara watershed. In this effort, community partners, led by Madison Metropolitan Sewerage District, are collaborating on a strategy called watershed adaptive management in which all sources of phosphorus in the watershed work together to reduce nutrient runoff over 20 years. The work began in 2012 and following a four-year pilot effort, it has transitioned to the full-scale implementation throughout the whole watershed. 2021 marks the fifth full year of the initiative.

#### Photo descriptions:

*Cover: Fall-planted winter rye cover crop the spring after it was* planted.

Above: Corn silage residue with fall-planted winter rye cover crop. This photo was taken following low-disturbance manure injection.

## President's Message **INGENUITY** and **ADAPTATION**



Martye Griffin,

Yahara WINS

president

This past year emphasized that nothing is certain. Who would have imagined at the beginning of 2020 how much different our lives would look by the end of it? For many of us, our plans and routines were dramatically altered. Even now, there is still uncertainty about how our lives will look in the future, from how we work to how we'll respond to other crises like climate change.

But 2020 also showed us that in the face of daunting challenges and uncertainty, people can be resilient and ingenious. It only took a year from the beginning of the pandemic in the U.S. to the availability of multiple safe and effective vaccines — a remarkable human achievement. Meanwhile, on a more personal scale, many people adapted their behaviors to a new situation to help others by working remotely, social distancing, and contributing aid to their communities.

It's accomplishments like this that can give hope for tackling the complex challenges we face, from global threats like climate change to local issues like water pollution. We see examples of innovation and creativity right here in the Yahara watershed. In 2020, conservation practices continued to gain popularity among local farmers, helped along by early leaders who demonstrated how these practices can work on their farms. Yahara WINS grants funded research and exploration of new practices, such as treating manure to remove phosphorus, that could pave the way for new approaches to

## CONTENTS

2020 Phosphorus Reductions	3-4
Partner Highlights	5-6
Growing Participation	7
Yahara Pride Farmer Profile	8
Innovation Projects	9-10
Innovation Projects Water Quality Data	9-10 11-12

phosphorus reduction in the future. And beyond Yahara WINS, project partners are finding innovative ways to reduce phosphorus, such as Dane County's legacy sediment "Suck the Muck," which are projects that are achieving success across the watershed.

Where there is a large challenge, there can be uncertainty, but there can also be optimism. Here in the Yahara watershed, although we face the uncertainties of climate change and evolving land use patterns when looking to the future of what our regional water quality can be, we find optimism in the dedication and ingenuity of project partners to solve problems - and what they have already accomplished so far.

# 2020 PHOSPHORUS REDUCTIONS

#### SUMMARY OF REDUCTIONS

Yahara WINS partners reported phosphorus reductions significantly above the reduction goals for 2020 in the project's cost model, meaning the project is exceeding expectations for modeled phosphorus reductions at this point of the project. The annual reduction goal for 2020 was 33,503 pounds, and partners reported a **total annual reduction of 61,823 pounds.** 

The map at right shows how much phosphorus was reduced in 2020 per reach (sub-area) of the Total Maximum Daily Load (TMDL) area. Note that the pounds reduced per TMDL reach will vary from year to year, with some reaches above and some below their projected reduction. This is because opportunities for phosphorus reduction in the early years of the project have arisen in certain areas of the watershed, leading to greater reductions in those areas. All reductions in this map are in pounds. Reductions by reach due to YPF practices were calculated based on pounds reduced per acre, per reach.

**DORN CREEK** (TMDL REACH 63)

Phosphorus reduction goal, 2020: 718

Actual reported: 6,323

PHEASANT BRANCH CREEK (TMDL REACH 62)

Phosphorus reduction goal, 2020: 3,203

Actual reported: 4,305

NINE SPRINGS CREEK (TMDL REACH 65)

> BADFISH CREEK, YAHARA RIVER (TMDL REACH 69)

Actual: 9,103

Phosphorus reduction goal, 2020: 8,008

Phosphorus reduction goal, 2020: 1,232

**Actual:** 146



#### YAHARA RIVER, MENDOTA & MONONA (TMDL REACH 64)

Phosphorus reduction goal, 2020: 14,582

Actual reported: 32,615

YAHARA RIVER, WAUBESA & KEGONSA (TMDL REACH 66)

**Phosphorus reduction goal, 2020:** 5,103

Actual reported: 6,308

#### YAHARA RIVER (TMDL REACH 67)

Phosphorus reduction goal, 2020: 13

Actual: 898

#### YAHARA RIVER (TMDL REACH 68)

**Phosphorus reduction goal, 2020:** 645

Actual: 2,125

## HOW PHOSPHORUS REDUCTIONS ARE DETERMINED

The pounds of phosphorus reduced by each TMDL reach are reported by the partners that help implement phosphorusreducing practices: Dane County Land and Water Resources Department (LWRD), Yahara Pride Farms (YPF), Rock County Land Conservation Department (LCD), Columbia County Land Conservation Department (LCD), and Yahara WINS grant recipients. Partners determine the amount of phosphorus reduced based on models, which predict how much a given conservation practice (or mix of practices) will reduce phosphorus runoff.

No model can capture 100 percent of the complexity of a real-world watershed, including unpredictable weather and changes to practices on the land, but these models represent best available current data and are periodically updated as conservation experts learn more about factors that affect phosphorus runoff.

In addition to tracking modeled pounds, Yahara WINS collects water quality monitoring data to determine what phosphorus levels are present in water bodies while practices are being implemented on the land. The modeled phosphorus reductions count toward the District's phosphorus reduction goals for the adaptive management project, while the water quality monitoring data can tell how effective those on-land practices are over time and can indicate whether more actions are needed to achieve the in-stream phosphorus concentration standard.

# PARTNER **HIGHLIGHTS**



Yahara WINS provides funding to conservation partners to incentivize and facilitate implementation of conservation practices throughout the watershed that are designed to keep nutrients on the land. Dane County LWRD, YPF, Rock County LCD, and Columbia County LCD receive Yahara WINS funding that is used to support staff time and cost-share to assist farmers with the implementation of phosphorus reduction practices. This section contains highlights of their work to support Yahara WINS in 2020.

#### DANE COUNTY LWRD

Dane County performs some conservation activities specifically in support of Yahara WINS and with WINS funding, and conducts many other activities with its own funding and elsewhere in the county. Efforts in the Yahara watershed in 2020 include:

- Reduced a total of 20,150 pounds of **phosphorus** from new and existing conservation practices
- Assisted 215 farmers in conservation activities and environmental compliance.
- Implemented 138 new conservation practices in the watershed.

Outside of Yahara WINS, Dane County also completed other conservation actions individually that will help water quality in the watershed, including acquisition of lands for conservation and completion of sediment removal in Token Creek, a Class II trout stream, through its Suck the Muck initiative.



A water and sediment control structure constructed by Dane County LWRD staff in 2015.

Photo: Dane County

## ROCK COUNTY LCD

Rock County contains a small portion of the Yahara watershed, where the Yahara River enters the Rock River. Many practices that Rock County helped implement in 2020 took place along the Yahara River, directly preventing runoff into the river.

- Reduced a total of 3,247 pounds of **phosphorus** from practices including harvestable buffers, a grassed waterway to control gully erosion, and wetland development within cropland to retain runoff. Of the total pounds reduced, 1,669 were from new practices in 2020, and 1,578 pounds were carryover from existing practices.
- Educated 5 landowners in the Yahara watershed about the Yahara WINS project.
- Planned for 4 additional harvestable buffers and a new wetland restoration in 2021.

#### COLUMBIA COUNTY LCD

The small, northernmost part of the Yahara Watershed is in Columbia County. Yahara WINS • entered into a phoshorus reduction agreement with Columbia County in 2018, making them the most recent conservation partner to join Yahara WINS. Columbia County has not yet reported phosphorus reductions as a part of Yahara WINS, but is in the process of gaining landowner support for voluntary implementon of conservation practices on their land.

Yahara Pride Farms (YPF) is a farmer-led watershed group, established in 2011, that promotes the implementation of conservation practices on farms in the Yahara watershed. In addition to distributing cost-share to fund these practices, YPF conducts extensive education to area farmers to introduce them to new farming practices that can keep soil and nutrients on the fields where they belong. Highlights of 2020 include:

Photo: fall-planted winter rye cover crop

Full partner reports describing activities performed for Yahara WINS in 2020 are available at:

#### www.yaharawins.org

#### YAHARA PRIDE FARMS

• A record-high number of sign-ups for costshare (see page 7 for more information) Reduced a total of **39,950 pounds of** phosphorus (rounded to nearest 10). • Added new practices eligible for cost-share: seeding grasses with alfalfa to increase the vegetative cover on alfalfa fields and delayed termination of alfalfa from fall to spring to keep roots in the soil over winter. Added about 600 acres of fields with multiple conservation practices, providing extra runoff protection to high-risk fields.

# GROWING PARTICIPATION



#### **RECORD-HIGH YAHARA PRIDE FARMS** SIGNUPS

In 2020, a record number of farmers in the watershed signed up for cost-share for conservation practices through Yahara Pride Farms (YPF), which receives funding from Yahara WINS. With the addition of 18 new farms in 2020 (a net increase of 11 from 2019), 56 farms implemented one or more conservation practices with the help of YPF cost-share. According to YPF, the increased signups may have partially been due to favorable weather for conservation practices, but also the increasing interest in conservation practices.

The practice with the biggest increase in signups from 2019 to 2020 was overwintering of cover crops, a practice that has been shown to result in 55% less water runoff and 50% less

soil loss annually than on fields with no cover crops. Additionally, YPF began offering costshare in 2020 for a new practice of delayed termination of alfalfa, which keeps alfalfa on fields over the winter rather than terminating it in the fall. Twenty-three farmers signed up for this practice, which acts like a cover crop to stabilize soil to prevent runoff.

YPF has been helping local farmers become more familiar with new conservation practices and learn how they can be implemented on their farms. Before implementing new practices, farmers need to have confidence that the practice will work on their farms. Through demonstration days and peer education, YPF is helping farmers grow that confidence in new practices and is providing resources to make implementation of those practices possible.

## YAHARA PRIDE FARMS FARMER PROFILE

We talked to Al Kalscheur, a farmer in the Sixmile Creek watershed north of Lake Mendota, about his runoff management practices and participation in YPF's cost-share program.

About the farm: Kalscheur operates a third-generation dairy farm. He milked cows until 2011, and now raises young heifers for other dairy farms in the community. He also grows crops on about 200 acres to feed the youngstock, and other area farmers use some of his acres to grow corn.

Conservation practices on the farm: Kalscheur has implemented several practices with the help of YPF cost-share:

- **Cover crops**. He plants winter rye, which not only helps keep soil on the land over the winter and spring, but also is used as a feed source for the youngstock.
- **Delayed alfalfa termination**, in which alfalfa is kept on fields until spring rather than being terminated in the fall. This practice helps prevent runoff, but may create less-thanideal field conditions in the spring; the cost-share helps compensate for the less desirable conditions.
- **No-till practices**, which reduce soil disruption and nutrient loss.

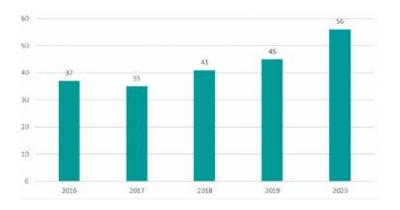
**Involvement with YPF:** He got involved with YPF because he had interest in conservation activities that aligned with the practices YPF promotes. Previously, he had worked with Dane County LWRD to install a manure collection and diversion system, which had the dual benefits of reducing runoff to a nearby ditch and helping to mix his manure storage pit.

"When I heard about the program, I thought, 'Well, that's kind of what I'm doing," Kalscheur said about the types of conservation practices YPF promotes. He said that the incentives and opportunities to learn about what other farmers were doing were additional motivations to participate in YPF conservation programs.

Farmers in the area are constantly learning from each other, he said, getting ideas for their own farms by seeing conservation practices working on other farms. The result is more and more farmers having success with conservation practices that at one time wouldn't have seemed possible. Kalscheur said his grandfather would have said some modern conservation practices, like no-till, would never work.

"But that's not the case," said Kalscheur. "It can be done."

#### Number of participating farms in YPF cost-share programs by year



Signups for YPF cost-share have increased as the Yahara WINS project progresses and area farmers learn from other farmers about successfully implementing conservation practices.



"Around here, I think everybody is pretty much in [Yahara Pride Farms], or knows about it for sure ... we're all pretty aggressive around here, and if something works, they're going to try it, too."

#### - Al Kalscheur

Below: A stalk of winter rye from a cover crop Kalscheur planted.



# **INNOVATION** PROJECTS



Yahara WINS prioritizes creative approaches to reducing nutrient pollution. New approaches to conservation can help overcome barriers to implementation, allowing farmers to incorporate conservation practices in ways that work for their farming operation. The following examples highlight how Yahara WINS funding is helping partners test out and implement new conservation practices that reduce phosphorus runoff.

#### TRC MANURE AERATION STUDY

Untreated manure is high in phosphorus, so farmers face a difficult choice between applying too much phosphorus to a parcel of land or transporting manure farther away, which is time-consuming and expensive. Yahara WINS awarded a grant in 2020 to TRC, a consulting firm, to test methods for treating manure to reduce its phosphorus content.

In the project, manure from storage lagoons on a beef cattle farm was aerated to reduce their phosphorus content. In the aeration process, microbes consume phosphorus out of nutrientrich wastewater and settle out, leaving less phosphorus in the liquid portion. There had been previous studies conducted in a lab to aerate the wastewater from the beef cattle farm, but the Yahara WINS grant funded this process at a larger scale to see if it would work in practice on a farm.

The study found that aeration of beef cattle manure reduces the phosphorus content of

liquid manure by 90%. This means that if a cattle farmer were able to implement manure treatment on site, they could spread the same amount of manure on the same amount of land with a much lower phosphorus impact on that parcel of land.

This manure aeration tank. onsite at a beef cattle farm, treats manure to separate phosphorus from the liquid portion, similar to how a wastewater treatment plant operates.



Photo: TRC

#### DANE COUNTY COVER CROPPING **ENHANCEMENTS**

Cover crops are a conservation practice that reduce runoff by holding soil in place between the harvesting and planting of cash crops. They have been a popular practice in the Yahara WINS project, with several area farmers implementing cover crops. In 2020, Dane County LWRD and UW-Extension received a Yahara WINS grant to support testing of innovative approaches to cover cropping to increase the efficiency and effectiveness of implementing this practice.

The project involved the use of a farm implement called a roller crimper to streamline the transition between cash crops and cover crops. A front-mounted roller crimper flattens the cover crop in the spring while simultaneously planting, allowing the farmer to reduce passes over the field, which saves time while avoiding the use of herbicides to terminate the cover crop. Another configuration of the roller crimper allows for crimping in-row while planting.

The project resulted in a modeled phosphorus reduction of 895 pounds in 2020 at a cost of \$28 per pound, making it a relatively lowcost phosphorus management technique. Dane County plans to continue assessing the return on investment of this practice and demonstrating it to local farmers to help increase its adoption.



This front-mounted roller crimper allows for simultaneous flattening of a cover crop while planting a new cash crop.

Photo: Dane County

Top photo: Manure composting at Berryridge Farm, Waunakee. YPF is leading an effort to encourage more manure composting, an innovative practice supported by Yahara WINS.

# WATER QUALITY MONITORING

# Badfish Creek, a Yahara River tributary

### **USGS WATER MONITORING**

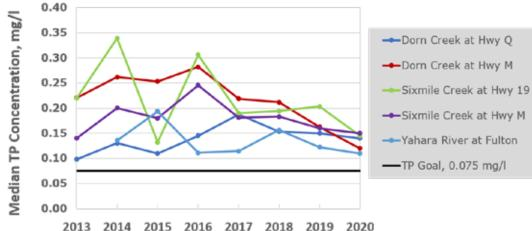
The U.S. Geological Survey (USGS) collects stream samples at locations throughout the watershed and brings them to the District lab to measure total phosphorus concentrations. During Water Year 2020 (October 2019 through September 2020), the watershed experienced about 10% less runoff than Water Year 2019, but the phosphorus loading into Lake Mendota in WY 2020 was about 50% less than in WY 2019.

This observation underscores that phosphorus loadings from year to year aren't necessarily predicted by the amount of runoff, but by the timing and intensity of runoff events. One storm or snowmelt event at the wrong time

of year can have dramatic impacts on the amount of phosphorus that reaches water bodies in the watershed. That's why the timing of conservation practices is also important. For example, getting cover crops planted earlier can help them establish earlier, making them more resilient to storms later.

Meanwhile, phosphorus concentrations at USGS monitoring sites showed 2020 values that were about the same as 2019 at some sites and lower at others. Notably, phosphorus concentrations at the station at Dorn Creek at Highway M continued a downward trajectory, reinforcing the effectiveness of the legacy sediment removal completed upstream of this location as part of Dane County's Suck the Muck initiative.

In-stream phosphorus concentrations by year show the most pronounced decrease in Dorn Creek at Highway M, downstream of Dane County's legacy sediment removal project.



Median Total Phosphorus (TP) Concentrations During

#### 2020 IN-STREAM PHOSPHORUS CONCENTRATIONS AT USGS MONITORING SITES

The sites numbered on the map are USGS water monitoring stations, which provide Yahara WINS with water quality data, including total phosphorus concentrations. The median growing season concentration for each site is listed below.

- 1) Sixmile Creek at Highway 19 2020 concentration: 0.15 mg/L
- 2) Sixmile Creek at Highway M 2020 concentration: 0.15 mg/L
- 3) Dorn Creek at Highway M 2020 concentration: 0.12 mg/L
- 4) Dorn Creek at Highway Q 2020 concentration: 0.14 mg/L
- 5) Yahara River at Fulton 2020 concentration: 0.11 mg/L

#### 6) Coming soon: Swan Creek

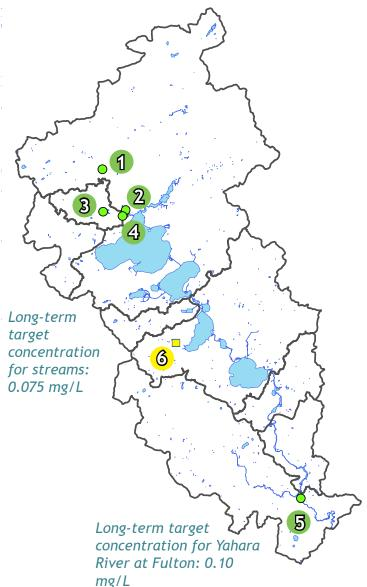
Another USGS station will be coming to Swan Creek at Lalor Road in Fitchburg in 2021, supported with resources provided by the City of Fitchburg, Town of Dunn, and Lake Waubesa Conservation Association (LWCA).

#### ROCK RIVER COALITION VOLUNTEER MONITORING

Volunteers from the Rock River Coalition (RRC) have collected samples at dozens of stream monitoring sites throughout the Yahara watershed since the project's outset, providing a data set that includes measures of stream health such as nutrient concentration, temperature, dissolved oxygen, clarity, and aquatic invertebrates present. This large data set can indicate changes over time in water quality over the course of the Yahara WINS project.

The pandemic affected RRC's volunteer monitoring in 2020, delaying the start of the monitoring season and impacting volunteer availability. However, RRC volunteers were still able to collect water samples at 31 of 34 stations in 2020 for nutrient analysis. Yahara WINS will continue funding RRC to support volunteer training, volunteer coordination and data management in recognition of its efforts to create a more comprehensive water quality data set for the watershed.





## WATER QUALITY Q&A

Yahara WINS receives water quality monitoring data that shows phosphorus contributions to local lakes and in-stream phosphorus concentrations each year. So what does this data mean? USGS scientist and Yahara WINS partner Todd Stuntebeck provides more context for water quality monitoring data in the following Q&A.

#### How does USGS monitor water quality throughout the watershed for Yahara WINS?

The Sixmile Creek watershed was selected by Yahara WINS as a pilot watershed to begin data collection. One of the reasons it was selected was to fill a known data gap — both Sixmile Creek and Dorn Creek (a subwatershed of Sixmile Creek) were both unmonitored tributaries to Lake Mendota — and because the Sixmile Creek watershed was an identified "pour point" by the Rock River TMDL. At each monitoring location, we collect water samples via an automated sampler during snowmelt or rainfall-induced runoff events. Selected samples are sent to the District laboratory for suspended solids and nutrients analyses. The resultant concentrations are used in conjunction with continuous streamflow data to compute daily loads (pounds or tons). These data help us understand annual and seasonal loads to Lake Mendota, and to help determine the long-term effects of urban and rural conservation practices applied to the watershed landscape. We also collect and analyze a water sample on or near the 15th of the month between May and October. The phosphorus concentrations from these samples are used to compute the median Growing Season phosphorus concentration, which is targeted to be 0.075 mg/l or lower.

#### How do you distinguish between trends and variation from year to year?

Annual trends of loads in a stream can really only be properly evaluated after a number of years of data are collected —some may say as many as 10 or even 20 or more, but it is highly dependent upon the system one is measuring. This is because variation in loads from year to year can be quite substantial. As an example, during Water Year 2019, more than 150,000 pounds of phosphorus were delivered to Lake Mendota from the tributaries alone, while about only half of that was delivered in 2020. This large reduction in loading was primarily due to differences in weather patterns (snowfall and snowmelt, rainfall, rainfall intensities and frequency of rainfall events), rather than the effects of conservation practices. More years of data collection help to cut through this inter-annual variation in streamflow and phosphorus loads and allows us to "see" the true trend signal.

## What does phosphorus loading data tell us compared to concentration data? What does each type of data mean for Yahara WINS?

Loads are computed by multiplying the concentrations of a particular constituent (sediment, phosphorus, nitrogen) in the stream by the amount of flow in the stream. Loading data tells us how much of a particular constituent is being delivered downstream. Many of our monitoring stations are located upstream from Lake Mendota, so we can determine how many pounds of phosphorus and other constituents are being delivered to the lake. Those data can also be used to determine how effective rural and urban conservation practices have been over time. The concentration of a constituent in the stream is what the biota [*living things*] in the stream are experiencing. Some constituents have concentration standards set; for example, the phosphorus standard established for most streams in Wisconsin is 0.075 mg/l. For the purposes of Yahara WINS, getting the growing season (May through October) concentration below that standard is the adaptive management goal.

# How can the data inform future decision-making in Yahara WINS? For example, what can the data tell us about the types and locations of practices that can have the biggest impact?

It is very difficult to determine the benefits of specific practices or their locations when measuring in a stream that has a large watershed unless one makes very substantial changes to many areas in the watershed. This is because many different sources in the watershed contribute runoff and phosphorus to the monitoring locations. If we can reduce the impacts of these other sources or greatly increase the implementation of practices in critical areas, the possibilities of assessing the value of those practices is more achievable.

#### What should partners know as they look at Yahara WINS data?

It takes a well-organized and trained team of people to collect, analyze and interpret the data that USGS generates for Yahara WINS. There are numerous policies and procedures that we follow to assure that the data that we report are of high quality and accuracy. The weather often dictates how and when field-collection activities are conducted, so much of this work can't be planned. In addition, the times at which field efforts must be done are often the worst times to be outside weather-wise. We have a small team of people at the USGS that are dedicated to making sure the best information is provided to the District for the WINS effort.

## **FINANCIALS**

#### 2020 FINANCIAL SUMMARY

The accompanying tables show Yahara WINS expenditures in 2020 as well as the adopted budget for 2021. The project ended the year with more unencumbered carryover than expected due to some anticipated projects not being carried out in 2020. Specifically, partners determined that the SWAT model update was not necessary, a new USGS gauging station was not funded in 2020, and interruptions to supporting services due to COVID-19 led to lower spending than budgeted.

The vast majority of Yahara WINS funding comes from Intergovernmental Agreement (IGA) signatories, which are local municipalities and utilities with a regulatory requirement to reduce phosphorus as part of the TMDL. However, Yahara WINS leadership is exploring additional funding options to provide the project with greater financial resilience and support for creative conservation projects.

## 2020 ADOPTED BUDGET (rounded to the nearest \$100)

Unencumbered carryover from 2019	\$0.00
REVENUE IGA participants Income from grants, other MOUs, etc. MGE Foundation Savings account interest <i>Total Revenue plus unencumbered</i> <i>carryover</i>	\$1,426,035 \$0 \$5,000 \$4,000 \$1,435,035
EXPENDITURES	
<ul> <li>Phosphorus reduction</li> <li>Dane County phosphorus reduction services agreement</li> <li>Columbia County phosphorus reduction services agreement</li> <li>Rock County phosphorus reduction</li> </ul>	\$540,000 \$20,000
services agreement Yahara Pride Farms phosphorus	\$95,000
services agreement	\$150,000
General phosphorus reduction practice funding Phosphorus reduction Innovative	\$50,000
Grant Program Subtotal	\$50,000 <b>\$905,000</b>
Water Quality Monitoring or modeling Water quality monitoring analytical services (MMSD) USGS joint funding agreement Rock River Coalition water quality monitoring USGS Gauging Station SWAT model update Subtotal	\$55,000 \$75,000 \$29,000 \$20,000 \$80,000 <b>\$259,000</b>
Supporting Services WINS staffing Financial audit Communications Miscellaneous Legal services agreement Subtotal	\$60,000 \$9,000 \$5,000 \$5,000 \$4,000 <b>\$83,000</b>
Transfer of funds to designated operating reserve	\$188,000
Total Expenditures	\$1,435,000
Revenue minus expenditures (potential unencumbered carryover)	\$35



Another financial development in 2020 was the approval of a 5-year budget for 2021-2025. This budget is available at www.yaharawins.org.

## 2021 ADOPTED BUDGET (rounded to the nearest \$100)

Unencumbered carryover from 2020

#### REVENUE

IGA participants Income from grants, other MOUs, etc. MGE Foundation Savings account interest Total Revenue Total Revenue plus unencumbered carryover

#### **EXPENDITURES**

**Phosphorus reduction** Yahara Clean 3.0 - Clean Lakes Alliance compact Dane County phosphorus reduction services agreement Columbia County phosphorus reduction services agreement Rock County phosphorus reduction services agreement Yahara Pride Farms phosphorus services agreement General phosphorus reduction practice funding Phosphorus reduction Innovative Grant Program Subtotal

Water quality monitoring analytical services (MMSD) USGS Gauging Station Subtotal

#### **Supporting Services**

WINS staffing Financial audit Communications Miscellaneous Legal services agreement Subtotal

operating reserve

**Total Expenditures** 

**Revenue minus expenditures** (potential unencumbered carryover) \$110,700

\$1,411,200 \$0 \$5,000 \$4,000 \$1,420,200 \$1,530,900

\$2,000

\$540,000

\$40,000

\$150,000

\$170,000

\$100,000

\$50,000 \$1,052,000

\$55,000 \$75,000 \$20,000 \$180,000

\$83,000

\$197,000 \$1,512,000

\$19,000

\$60,000 \$9,000 \$5,000 \$5,000 \$4,000

16

#### Water Quality Monitoring or modeling

USGS joint funding agreement Rock River Coalition water quality monitoring \$30,000

## Transfer of funds to designated

## YAHARA WINS PARTNERS

Intergovernmental Agreement (IGA) Signatories

#### Towns

Blooming Grove Burke Cottage Grove Dunn Middleton Westport

#### Villages

Cottage Grove DeForest Maple Bluff McFarland Shorewood Hills Waunakee Windsor

#### Cities

Fitchburg Madison Middleton (City) Monona Stoughton Sun Prairie

#### Others

Madison Metropolitan Sewerage District Village of Oregon WWTP Stoughton Utilities UW-Madison Wisconsin DNR

#### Interested Parties

Clean Lakes Alliance **Yahara Pride Farms** River Alliance of Wisconsin U.S. Geological Survey U.S. EPA Madison Gas & Electric Yahara Lakes Association **Dane County** Friends of Pheasant Branch Wisconsin Department of Agriculture, Trade and Consumer Protection Friends of Badfish Creek **Rock County Columbia County** 

**Bold =** Partner that has a funding agreement with Yahara WINS for conservation practice implementation.

#### IGA Executive Committee Members

Martin Griffin - District (President) Tom Wilson - Town of Westport (Vice President) Greg Fries - City of Madison (Secretary) Jeff Rau - Village of Oregon (Treasurer) Judd Blau - Village of DeForest (At-large) Laura Hicklin - Dane County Bob Uphoff - Yahara Pride Farms James Tye - Clean Lakes Alliance

## GLOSSARY

Adaptive management option: A Wisconsin compliance strategy for phosphorus that focuses on meeting in-stream phosphorus concentration targets in water bodies by reducing phosphorus runoff from the surrounding watershed.

**Growing Season:** The period of the year in which plants and crops grow. In Wisconsin, this period is typically May through October. USGS water quality monitoring for Yahara WINS is conducted during this period.

#### **Total Maximum Daily Load (TMDL):** A

"budget" for pollution for a water body or group of water bodies that defines the highest amount of a given pollutant that a water body can receive per day without experiencing adverse impacts. The Yahara watershed is part of the Rock River TMDL, so Yahara WINS is working to meet the phosphorus budget target defined by the TMDL.

**Water Year:** The 12-month period from October 1 to September 30 of the following year that is used by water scientists to measure total precipitation.

**Watershed:** An area of land where all surface water drains to the same water body. In the Yahara watershed, all runoff and streams lead to the Yahara river.



*Photo: Application of manure using low-disturbance manure injection on a fall-planted winter rye cover crop following corn silage.* 

Yahara WINS 1610 Moorland Road Madison, WI 53713

www.yaharawins.org

Contact: Kim Meyer, Watershed Program Coordinator Madison Metropolitan Sewerage District KimM@madsewer.org 608-334-6259



ROCK COUNTY				WITH DESCRIPTION FOR THE MONTH OF JULY 2021		07/30/2021
Account Number	Account Name	#Od	Check Date	Vendor Name	Description	Inv/Enc Amt
62-6200-0000-63100	Office&Misc Exp	P2100502	07/15/2021	US BANK	STAPLES OFFICE SUPPLIES	25.28
62-6200-0000-63101	Postage	P2100502	07/15/2021	US BANK	POSTAGE STAMPS	55.00
					Land Conservation PROG TOTAL	80.28
62-6225-0000-62119	Other Services	P2101582	07/22/2021	USDA APHIS GENERAL	USDA FIELD SERVICES	3,349.49
				1	Wildlife Damage/Assmts PROG TOTAL	3,349.49
62-6280-0000-64928	Cost Sharing	P2101544	07/08/2021	MULLIKIN REVOCABLE TRUST, ROBER	COST SHARE LR-006.21	7,140.00
		P2101563	07/15/2021	KITZMAN LIVING TRUST, GLEN AND	COST SHARE LR-005.21	3,881.00
		P2101564	07/15/2021	ATKINSON FARMS INC	COST SHARE LR-009.21	1,378.30
		P2101565	07/15/2021	WEBERPAL FARMS LLC	COST SHARE LR-005.20	3,020.00
		P2101566	07/15/2021	HENNING,LAURA AND MICHAEL	COST SHARE LR-008.21	2,100.00
		P2101567	07/15/2021	WEBERPAL FARMS LLC	COST SHARE LR-020.20	7,475.00
		P2101654	07/29/2021	HULLAH, LESLIE AND VIRGINIA	COST SHARE LR-028.20	13,664.00
		P2101655	07/29/2021	HULLAH, LESLIE AND VIRGINIA	COST SHARE LR-027.20	10,316.00
		P2101656	07/29/2021	HULLAH, LESLIE AND VIRGINIA	COST SHARE LR-001.21	5,212.00
				LWC Pla	LWC Plan Implementation Grant PROG TOTAL	54,186.30
62-6350-0000-62101	Appraisal Fees	P2101542 P2101543	07/08/2021 07/08/2021	PRECISION APPRAISAL AND REAL E PRECISION APPRAISAL AND REAL E	CONSERVATION EASEMENT APPRAISA CONSERVATION EASEMENT APPRAISA	3,250.00 3,250.00
					PDR/PACE PROG TOTAL	6,500.00

COMMITTEE: AE - LAND CONSERVATION

Page: 1

COMMITTEE: AE - LAND CONSERVATION