NOTE: This meeting will be held in person and Via ZOOM



PLANNING & DEVELOPMENT COMMITTEE MEETING THURSDAY, SEPTEMBER 9, 2021 – 8:00 A.M. ROCK COUNTY COURTHOUSE N1/N2 CONFERENCE ROOM - (5th Floor) AND VIA ZOOM CALL: 1-312-626-6799

MEETING ID: 883 7311 9887 PASSCODE: 480254

Join Zoom Meeting

https://us02web.zoom.us/j/88373119887?pwd=U2dhZGppVlgrWG5DdjlZQkJlTVlpdz09

Meeting ID: 883 7311 9887

Passcode: 480254 One tap mobile

+13126266799,,88373119887#,,,,*480254# US (Chicago)

Dial by your location

+1 312 626 6799 US (Chicago)

If you are interested in providing public comments on items on this agenda, you must submit your comments by noon on Wednesday, September 2, 2021. To submit a public comment use the following email: planning@co.rock.wi.us.

Join from a telephone:

- On your phone, dial the phone number provided above
- Enter the meeting ID number when prompted, using your dial-pad.
- Please note that long-distance charges may apply. This is not a toll-free number.
- Supervisors: Please identify yourself by name
- Please mute your phone when you are not speaking to minimize background noises
- We are new at holding meetings this way, so please be patient

Instructions for the hearing impaired –

https://support.zoom.us/hc/en-us/articles/207279736-Getting-started-with-closed-captioning

Amended 9/3/21 to Included Item 6 A

Agenda PLANNING & DEVELOPMENT COMMITTEE MEETING THURSDAY, SEPTEMBER 9, 2021 – 8:00 A.M. ROCK COUNTY COURTHOUSE N1/N2 CONFERENCE ROOM - (5th Floor) AND VIA ZOOM

CALL: 1-312-626-6799 MEETING ID: 883 7311 9887 PASSCODE: 480254

- 1. Call to Order
- 2. Adoption of Agenda
- 3. **Action Item:** Approval of Minutes of the Planning & Development Meeting held August 26, 2021 at 8:00 am
- 4. Citizen Participation, Communications and Announcements
- 5. Code Enforcement
 - A. Action Item Land Divisions:
 - 1. 2021 049 (Turtle Township) Tall Trees Subdivision (33 Lots)
 - 2. 2021 054 (Turtle Township) Hasseler (1 Lot CSM)
- 6. Community Development
 - A. **Possible Action Item**: Initial Review of Proposed Changes to the Rock County Policies and Procedures Manual (Sent to Committee via email due to size of file)
- 7. Economic Development
- 8. Corporate Planning
- 9. Finance

A. Information Item: Committee Review of Payments

B. Action Item: Transfers

- 10. Director's Report
- 11. Committee Reports
- 12. Adjournment

NOTE: A Quorum of the Rock County Housing Authority may be in attendance at this meeting for discussion, however no formal action will be taken by the Housing Authority.

Future Meeting Dates

September 23, 2021 October 14, 2021



Agenda PLANNING & DEVELOPMENT COMMITTEE MEETING THURSDAY, AUGUST 26, 2021 – 8:00 A.M. ROCK COUNTY COURTHOUSE N1/N2 CONFERENCE ROOM - (5th Floor) AND VIA ZOOM

The meeting of the Rock County Planning & Development Committee was called to order at 8:00 a.m. on Thursday, August 26, 2021. Chair Sweeney presided. Supervisors present in person: Al Sweeney. Supervisors present via Zoom: Wes Davis, Robert Potter, Russ Podzilni. QUORUM PRESENT. Supervisor Wayne Gustina absent.

Rock County Staff Present: Andrew Baker (Planning Director), Christine Munz-Pritchard (Senior Planner), Dana Sanwick (Office Coordinator).

Rock County Staff via Zoom: Steve Godding (Planner III), Matt Wesson (Environmental Health Supervisor), Janice Baumann (Environmental Health Specialist III).

Other Supervisors present via Zoom: Kathy Schulz, Shirley Williams.

Others present in person: Jane Pettit, Gary Pettit, Jake Pettit, Bill Thompson, Peter Madden.

Others present via Zoom: Jason Heidenreich (Rock County Housing Authority), Dennis H, Doug, Pat.

- Call to Order
 Roll Call
- 2. Adoption of Agenda

Moved by Russ Podzilni **Seconded by** Wes Davis **Approved** (4-0)

3. **Action Item:** Approval of Minutes of the Planning & Development Meeting held August 12, 2021 at 8:00 am

Moved by Wes Davis **Seconded by** Russ Podzilni **Approved** (4-0)

- 4. Citizen Participation, Communications and Announcements
- 5. Code Enforcement
 - A. **Action Item: Public Hearing**. Shoreland Conditional Use Permit Application 2021 001: Pettit Campground.

Motion to enter public hearing:

Moved by Russ Podzilni Seconded by Robert Potter

Approved (4-0)

Motion to close public hearing:

Moved by Russ Podzilni **Seconded by** Robert Potter **Approved** (4-0)

Mr. Pettit, applicant, explained the proposed project is to put in camp 26 or 27 camp site that are 30x60 with water, electric, and sewer. Privacy fence will enclose campground and there is a retention pond and a berm.

Andrew Baker added that it is a new campground that is separate from the current campground the Pettit's own. The amount of grading to install the roadway and utilities lead to today for a conditional use permit.

Bill Thompson spoke on behalf of the Bay Shore Condominiums. Concern with Milton Township not adhering to ordinance that rear setback should be 50 feet, but plans were approved with a 25-foot setback.

Andrew Baker read an e-mail from Deb Boomsma asking Rock County Planning to deny due to Milton Township not adhering to ordinance of a 50-foot rear setback.

Chris Munz-Pritchard explained that Rock County Planning does not have control over the ordinance of Milton Township. Rock County Planning can only approve or deny what is in the Rock County ordinance and cannot change what Milton Township approved.

B. **Action Item:** Approve, Approve with Conditions or Deny Shoreland CUP 2021 001: Pettit Campground.

Motion to approve with conditions as presented, including the 9 factors of section 4.214(3)(C)

Moved by Robert Potter Seconded by Russ Podzilni Approved (4-0)

Section 4.214(3)(C) references "Standards Applicable to All Conditional Uses." In deciding a conditional use permit application, the Committee shall evaluate the effect of the proposed use upon (ordinance language is in *italics* below and staff comments are in standard **bold** font):

- 1. The maintenance of safe and healthful conditions. Safe and healthful conditions will be maintained based on the proposed plan.
- 2. The prevention and control of water pollution including sedimentation. The extent of the proposed grading does cause a short-term concern for sedimentation that doesn't existing today. An erosion and sediment control plan is in place and must be followed.
- Compliance with local floodplain zoning ordinances and opportunity for damage to adjacent properties due to altered surface water drainage.
 Surface water drainage will be directed generally to the north east corner of the site where a storm water management basin and biofilter is planned. The project is not located in the Floodplain.
- 4. The erosion potential of the site based on the degree and direction of slope, soil type and vegetative cover. There is potential for short term erosion during construction of this project. Care must be taken to implement temporary erosion and sediment control measures. In review of all permits, Staff recommends minimize land disturbance as much as possible.

- 5. The location of the site with respect to existing or future access roads. Access road are planned.
- 6. The need of the proposed use in a shoreland location. The proposed project is the landowner's preferred option to change the land use in the Shoreland District. Approximately two thirds of the proposed campground is withing the Shoreland District. There are no alternatives to move the campground outside of the district, but if the plan is followed there will be minimal or no adverse impacts to the Shoreland area.
- 7. Its compatibility with uses on adjacent land. The use of the land will clearly change with this proposal. While the campground will not be inhabited on a year-round basis, the use can generally be deemed as residential (i.e. not commercial, industrial, etc). The compatibility with the adjacent property to the west was discussed at length during the Town of Milton approval process. Individual situations may cause conflicts in the future, just as in any neighborhood, but in the big picture the land uses are compatible.
- 8. The amount of liquid and solid wastes to be generated and the adequacy of the proposed disposal system. The sites will be served by sewer.
- 9. Location factors under which:
 - a. Domestic uses shall be generally preferred; This standard can generally be met.
 - b. Uses not inherently a source of pollution within the area shall be preferred over uses that are or may be a pollution source; This standard can generally be met.
 - c. Use locations within an area tending to minimize the possibility of pollution shall be preferred over a use locations tending to increase that possibility. This standard can generally be met.

Recommendation(s) or Action(s):

Agency Staff recommends approval of the Shoreland Conditional Use Permit #2021 001 with the following conditions for the Committee to consider:

- 1. The smallest amount of bare ground shall be exposed for as short a time as feasible and re-stabilized in a timely fashion with approved Best Management Practices. Temporary BMPs shall be installed to minimize the chance of erosion and sedimentation during the duration of the project.
- 2. The project shall be completed according to the approved plans and conditions of approval unless minor revisions are approved in advance by Staff. Significant revisions to the plans will require additional review and action by the Committee.
- 3. All other necessary permits or approvals for the project shall be obtained prior to starting work on site. At the time of this recommendations, approvals have already be obtained from the Town of Milton, the Land Conservation Department for storm water and erosion control, the Health Department for Campground standards and the state for the sewer connection.
- 4. This permit expires one year from the date of Committee approval unless approved otherwise.

Committee Comments and questions:

Supervisor Davis questioned how high the retaining wall along E Vincent Rd will be. Andrew Baker responded it is an existing wall.

Matt Wesson, Rock County Public Health, approved the permit for the initial construction plan for the campground. After approvals are obtained from all other agencies and the campground is built a review will be completed before the campground license is issued.

Supervisor Davis asked what the bio-hazard treatment is for the retention pond. Chris Munz-Pritchard responded that the retention pond would fall under storm water management.

C. **Action Item: Public Hearing** for Proposed Ordinance Titled: *AMENDING VARIOUS SECTIONS OF THE ROCK COUNTY SHORELAND ZONING ORDINANCE (CHAPTER 4 PART 2)*

Motion to enter into public hearing:

Moved by Wes Davis **Seconded by** Russ Podzilni **Approved** (4-0)

Motion to exit public hearing:

Moved by Wes Davis **Seconded by** Robert Potter **Approved** (4-0)

No public comments.

D. **Action Item:** Consider for Recommendation to the Full County Board a Proposed Ordinance Titled: *AMENDING VARIOUS SECTIONS OF THE ROCK COUNTY SHORELAND ZONING ORDINANCE (CHAPTER 4 PART 2)*

Moved by Robert Potter **Seconded by** Russ Podzilni **Approved** (4-0)

Andrew Baker provided an explanation of the changes that are being requested to the Rock County Shoreland Zoning Ordinance. Most noticeable change is the 50-foot setback changing to 25-foot setback when certain requirements are met.

Chris Munz-Pritchard explained the change was being initiated after reviewing several requests for variances regarding garages near the road.

E. Land Divisions:

1. 2021 040 (Turtle Township) – Gander (3 Lot CSM)

Motion to approve with conditions

Moved by Wes Davis Seconded by Robert Potter

Denied (3-1) by vote below:

Wes Davis - No

Russ Podzilni – Yes

Robert Potter – No

Al Sweeney – No

Specific P&D Approval is required for Lot 3 based on the "pole". The "pole" area is 699.86 (+/-) feet in length, however the max length per ordinance is 250 feet in length. This area needs to be reduced unless otherwise approved by the P&D Committee based on the Ordinance exceptions noted above. The lot may also be approved as proposed if a building restriction is included to limit the building area to the pole area of the lot (i.e. not the flag or behind the existing lots fronting on Clinic Rd.), however that is not the landowner's preferred option in this case.

- 1. Note on Final CSM "No buildings which produce wastewater are allowed on Lots 2 or 3 until acceptable means of wastewater disposal is approved by the necessary governmental agencies".
- 2. Access control needs to be reviewed prior to the creation of two of these lots due the proximity of the intersection. Current there is a plan to have a joint access/driveway for Lots 2 and 3.
- 3. The minor land division falls under extraterritorial jurisdiction of the City of Beloit and may need additional approvals.
- 4. The drainage way on the parent parcel shall be documented with an easement.
- 5. Existing easements shall be shown and proposed utility easement(s) shall be placed on lots as requested by utility companies (where applicable).
- 6. Two of the proposed lots do not meet the minimum lot size of 35 acres in the A-E zoning district. The town will need to re-zone the lots to meet the town zoning district's requirements.
- 7. Final CSM shall be submitted to and approved by the Agency within one year after preliminary approval.
- 8. Final CSM shall be recorded with the Rock Co. Register of Deeds within 6 months of final approval.

Discussion on the location of the driveway and the orientation as a flag lot. Driveway is proposed to be on Clinic Rd creating a driveway is that over ordinance length. Option is to have frontage and driveway on Minnie Lane.

6. Community Development

A. **Action Item**: Consider for Recommendation to the Full County Board a Proposed Resolution Titled: Authorizing Financial Support to Fund a Study of Potential Options to Expand the Services Offered By the Rock County Housing Authority

Moved by Wes Davis **Seconded by** Robert Potter **Approved** (3-1) **by vote below:**

Wes Davis – Yes Russ Podzilni – No Robert Potter – Yes Al Sweeney – Yes

Supervisor Kathy Schulz introduced this motion and explained why the Housing Authority is asking for the study to be done.

Andrew Baker explained a Request For Proposal is being requested to hire a consultant to explore the options available to the Housing Authority beyond the current HOME program.

Supervisor Davis asked Andrew to explain where the HOME funding comes from. Andrew explained the consortium between Rock County, Janesville, and Beloit and how funding is acquired for rehab projects.

- 7. Economic Development
- 8. Corporate Planning
- 9. Finance
 - A. Information Item: Committee Review of Payments
 - B. Action Item: Transfers
- 10. Director's Report

Andrew Baker reported that Jennifer Borlick is making progress on redistricting and has created a draft of the redistricting map.

Budget meeting for Planning & Development was positively received by administration.

- 11. Committee Reports
- 12. Adjournment at 9:26AM

Moved by Wes Davis Approved (4-0) Seconded by Robert Potter

Future Meeting Dates

September 9, 2021 September 23, 2021



ROCK COUNTY

Planning & Development Agency

INTEROFFICE MEMORANDUM

TO: Rock County Planning and Development Committee

FROM: Andrew Baker – P&D Agency Staff

SUBJECT: Preliminary Approval of Land Divisions

DATE: August 31, 2021

REGARDING MEETING DATE: September 9, 2021

Land Division Summary:

The following owners are seeking Land Division Preliminary Approval from the P&D Committee:

- 1. 2021 049 (Turtle Township) Tall Trees Subdivision (33 Lots) (To Town Board 9/1/2021)
- 2. 2021 054 (Turtle Township) Hasseler (1 Lot CSM) (To Town Board 9/8/21)

Land Division Recommendation(s) or Action(s):

P&D Agency Staff recommends Preliminary Approval the above referenced land division(s) with conditions as presented.

As a reminder, scheduling action on a land division prior to full Town preliminary approval (regarding item 4,5&6) is not consistent with the Committee's normal procedures. The normal procedure is to not have a land division on the agenda for action until the Town approves it. Our agenda is due to Administration by noon on the Tuesday of the week prior to our Thursday morning Committee meeting. That span of time constitutes seven evenings that the Towns could possibly have meetings. Therefore, in order to the specific requests from the property owners, Staff feels it is appropriate to schedule County action so long as the Town will take final action prior to the County meeting date if specifically requested. We welcome an input the Committee may have regarding this temporary revision to the normal procedures.

To: Planning and Development Committee

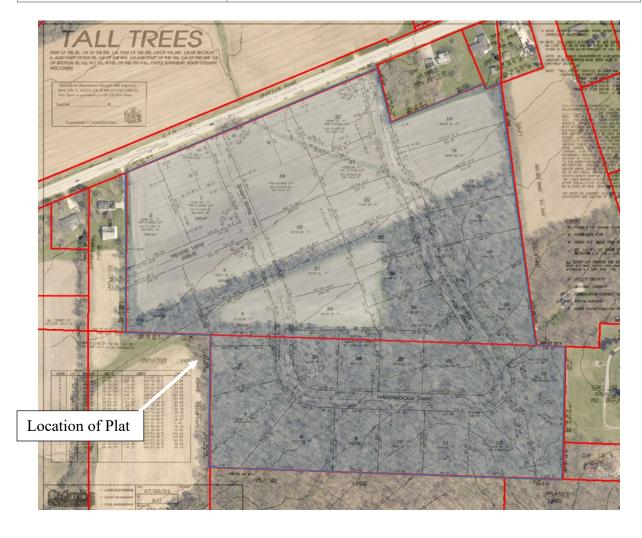
Deb Bennett, Clerk Town of Turtle

Andrew Baker, Planning Director Rock County

From: Chris Munz-Pritchard, Senior Planner Rock County

Date: August 9, 2021

	Summary of Request						
Requested Approvals:	Subdivision Plat, Major Land Division #LD 2021 049						
Subdivision Name:	Tall Trees						
Location:	Tax ID: 038 00104503 Parcel Number: 6-19-46.3 Tax ID: 038 001115 Parcel Number: 6-19-121						
Town:	Turtle						
Zoned:	Rural Residential District (R-R)						



The proposed plat is located in the Town of Turtle. The proposed subdivision consists of 33 lots located on an existing 32.411 acre & 18.519 acres lot totaling 50.93 acres (+/-). This layout includes two curb cuts on the existing E County Road S. Residential is a permitted use in this zoning district.

Recommendation

Staff recommends preliminary approval of subdivision plat subject to the following conditions of approval:

1. Prairie View Drive shall be constructed to meet the minimum requirements of street frontage for Lot 2 and 3. Additionally, this is a dead-end that is roughly 521.46 feet long and may require a cul-de-sac for safety. I would recommend that the local fire inspector review and approve the dead-end.



- 2. Rural residential lots shall have a minimum lot size 40,000 square feet for single family structures, and 55,000 square feet for two (2) family structures.
 - a. This minimum requirement is established for POWTS. Some of these lots have Drainage Easement (DE) and Conservation Easements (CE) and could make placement of the building with a POWTS on the property (example lot 1, lot 13). Per 4.116—each lot shall meet the following:
 - Each residential building shall utilize a POWTS and water well, and the lot shall contain an adequate POWTS area, to include a primary area and replacement area.
 - Each lot shall contain a building envelope of two thousand (2,000) square feet excluding front, rear, and side yards in accordance with applicable building setback lines, ESA, and cultural resources, with said building envelope not to be located closer than ten (10) feet from any part of the POWTS area.
 - Each lot shall also contain useable open space of not less than seventy percent (70%) of the gross area of the lot, entailing the gross square

footage of the lot, less three thousand (3,000) square feet for potential building, driveway, or parking use, less fifty percent (50%) of the POWTS area.

- b. The lots with double frontage have even further limitations in terms of buildable area. These lots should be verified setbacks can be meet and is buildable.
- 3. Each lot needs to meet the minimum requirements of the Rural Residential District (R-R) zoning district. Lot 33 had no lot size indicated on the preliminary.
- 4. Utility easements to be located on lots as requested by utility companies.
 - a. Per 4.116 (4)(a) An easement, entailing a minimum of eight (8) feet on each side of all rear lot lines or side lot lines, running across lots or along front lot lines where necessary, shall be required for the installation of utility facilities. If required, such easements shall be noted as "Utility Easement" on the CSM or Subdivision Plat.
- 5. Utilities shall be installed prior to the final approval of the subdivision plat. And exception to this requirement may be approved if evidence is provided that the utility installation has been paid or in full and there is an agreement as to which contractor is responsible for site restoration and stabilization.
- 6. This does fall into the extra Territorial Jurisdiction (ETJ) Area boundary for the City of Beloit.



- 7. Construction Site Erosion Control Permit shall be obtained from the Rock County Land Conservation Department prior to the start of any clearing and grubbing activity.
- 8. A Storm Water Management Permit shall be obtained from the Rock County Land Conservation Department prior to the start of construction. Preliminary easements shown on the preliminary plat may be revised based on the approval Storm Water Management Plan.
- 9. A Homeowners Association shall be responsible for maintenance of the storm water management facilities. Evidence of the documentation to establish the Homeowners Association shall be provided prior to final plat approval. In the event that homeowners association is not recorded the Town reserves the right to maintain and special assess to the property owners. The management and restrictions association with the storm water facilities, including all drainage easements, shall be specified in the Association Documentation and noted on the final plat on each applicable lot. Final approval of the management and restrictions shall come as part of the Storm Water Management Permit process.
- 10. A note shall be included on the final plat which states "No filling or grading may occur nor any structure built within any drainage easement delineated on this Plat. Refer to recorded storm water management agreement for required facility maintenance."
- 11. The Storm Water Management Plan shall include a driveway culvert size for each lot. Driveway culverts for the large swale planned on the east side of Forest View Drive shall be designed as part of the Storm Water Management Permit process and installed as part of the road construction process.
- 12. The developer shall be responsible for all costs to the Town of Turtle (or other entity working as the Town's agent) associated with the review of road construction plans and on-site inspections during construction.
- 13. Road construction plans shall be submitted to and approved by the Town of Turtle or another entity working as the Town's agent. The design shall incorporate the most recent standard road cross-section. The road construction plans shall include a proposed schedule for asphalt pavement and gravel shoulder installation as it relates to the development of lots. The developer shall be responsible for all costs associated with road construction improvements.
- 14. Construction Plans for the intersections with County Hwy S shall be approved by the Rock County Public Works Department. Specifically, Forest View Drive shall intersect with Hwy S at a 90 degree angle unless otherwise justified in the approval process.

- 15. Site improvements may be necessary at the intersections to improve safety. This may include both improvements to the road and/or maintenance of vegetation to improve site distance. Consideration of any necessary improvements should be made during the road construction plan review process.
- 16. The developer shall reimburse the Town of Turtle for the installation of the necessary road signs as included and approved in the road construction plans.
- 17. A performance bond or similar financial instrument shall be provided to the Town of Turtle to provide assurance for the road construction work (e.g. final lifts of asphalt, gravel shoulders, etc) that is scheduled to be completed after the final approval of the subdivision plat. The amount and duration shall be approved by the Town of Turtle and be released only after final acceptance of the roads by the Town of Turtle.
- 18. Developer shall provide the Town of Turtle as-built plans documenting the construction of the public roads. The level of detail required shall be decided as part of the plan review and approval process.
- 19. Final subdivision plat to be submitted and approved by the Planning and Development Agency within thirty-six (36) months of the date of Preliminary approval by the Planning and Development Committee.

4.112 Preliminary Land Division	
The location of the land division by section, township, and range, approximate location and dimension of all property lines on and adjacent to the land division, to include ownership, and existing and proposed County, Town, and City/Village (if applicable) zoning designations on the land division;	Zoning Designation on the land is missing.
The approximate location and dimension of all existing and/or proposed lots, outlots, units, and blocks numbered for reference, and indication of lot, outlot, unit, or block use if other than single-family residential, on the land division;	Meets minimum requirements.
The approximate location, dimension (if applicable), and name (if applicable) of all existing and/or proposed buildings, accessory buildings, streets, alleys, public ways, rail lines, private water wells or public water supply systems, POWTS or public sanitary sewer systems, any other utilities, easements, vegetative land cover types, ESA, cultural resources, productive agricultural soils, woodlands, surface water features, drainage ways, detention or retention areas, cemeteries, bridges/culverts, and rock outcroppings on the land division, and any other information required by the Administrator;	Meets minimum requirements.

The approximate location, dimension, and name (if applicable) of all proposed dedicated public parks or outdoor recreation lands, or other public or private dedication or reservation, with designation of the purpose thereof and any conditions of the dedication or reservation, as well as the location of proposed utility, drainage way, and pedestrian way easements, on the land division;	Meets minimum requirements.
A preliminary concept for connection with an existing public sanitary sewer and water supply system or an alternative means of providing treatment and disposal of sewage and water supply, on the land division;	Meets minimum requirements.
A preliminary concept for collecting and discharging stormwater on the land division;	See #8 above
Topography with two (2) foot contour interval on the land division (Subdivision Plats only)	Meets minimum requirements.
A scale, north arrow, and date of creation;	Yes

Any other information as required in accordance with Sec. 236.34 and 236.11, Wisconsin Statutes

AND PLANS INC

6-19-46-1

6-19-46-1

6-19-46-1

6-19-46-1

6-19-46-1

6-19-46-1

6-19-46-1

6-19-46-1

6-19-46-1

6-19-46-1

6-19-46-1

6-19-46-1

6-19-46-1

6-19-46-1

6-19-46-1

6-19-46-1

6-19-46-1

6-19-46-1

6-19-46-1

6-19-46-1

6-19-46-1

6-19-46-1

6-19-46-1

6-19-46-1

6-19-46-1

6-19-46-1

6-19-46-1

6-19-46-1

6-19-46-1

6-19-46-1

6-19-46-1

6-19-46-1

6-19-46-1

6-19-46-1

6-19-46-1

6-19-46-1

6-19-46-1

6-19-46-1

6-19-46-1

6-19-46-1

6-19-46-1

6-19-46-1

6-19-46-1

6-19-46-1

6-19-46-1

6-19-46-1

6-19-46-1

6-19-46-1

6-19-46-1

6-19-46-1

6-19-46-1

6-19-46-1

6-19-46-1

6-19-46-1

6-19-46-1

6-19-46-1

6-19-46-1

6-19-46-1

6-19-46-1

6-19-46-1

6-19-46-1

6-19-46-1

6-19-46-1

6-19-46-1

6-19-46-1

6-19-46-1

6-19-46-1

6-19-46-1

6-19-46-1

6-19-46-1

6-19-46-1

6-19-46-1

6-19-46-1

6-19-46-1

6-19-46-1

6-19-46-1

6-19-46-1

6-19-46-1

6-19-46-1

6-19-46-1

6-19-46-1

6-19-46-1

6-19-46-1

6-19-46-1

6-19-46-1

6-19-46-1

6-19-46-1

6-19-46-1

6-19-46-1

6-19-46-1

6-19-46-1

6-19-46-1

6-19-46-1

6-19-46-1

6-19-46-1

6-19-46-1

6-19-46-1

6-19-46-1

6-19-46-1

6-19-46-1

6-19-46-1

6-19-46-1

6-19-46-1

6-19-46-1

6-19-46-1

6-19-46-1

6-19-46-1

6-19-46-1

6-19-46-1

6-19-46-1

6-19-46-1

6-19-46-1

6-19-46-1

6-19-46-1

6-19-46-1

6-19-46-1

6-19-46-1

6-19-46-1

6-19-46-1

6-19-46-1

6-19-46-1

6-19-46-1

6-19-46-1

6-19-46-1

6-19-46-1

6-19-46-1

6-19-46-1

6-19-46-1

6-19-46-1

6-19-46-1

6-19-46-1

6-19-46-1

6-19-46-1

6-19-46-1

6-19-46-1

6-19-46-1

6-19-46-1

6-19-46-1

6-19-46-1

6-19-46-1

6-19-46-1

6-19-46-1

6-19-46-1

6-19-46-1

6-19-46-1

6-19-46-1

6-19-46-1

6-19-46-1

6-19-46-1

6-19-46-1

6-19-46-1

6-19-46-1

6-19-46-1

6-19-46-1

6-19-46-1

6-19-46-1

6-19-46-1

6-19-46-1

6-19-46-1

6-19-46-1

6-19-46-1

6-19-46-1

6-19-46-1

6-19-46-1

6-19-46-1

6-19-46-1

6-19-46-1

6-19-46-1

6-19-46-1

6-19-46-1

6-19-46-1

6-19-46-1

6-19-46-1

6-19-46-1

6-19-46-1

6-19-46-1

6-19-46-1

6-19-46-1

6-19-46-1

6-19-46-1

6-19-46-1

6-19-46-1

6-19-46-1

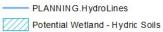
6-19-46-1

6-19-46





2010 Topography 2020 Air Photo







(d) RURAL RESIDENTIAL DISTRICT (R-R)

- (1) Purpose and Intent of R-R District. The purpose of the Rural Residential (R-R) District is to provide a method of obtaining the residential goals, objectives, and policies of the Land Use Plan. The intent of the R-R District is to provide for rural residential development on sites served by private sewer systems. The areas zoned R-R should be in and around existing residential development areas indicated on the Land Use Plan Map. These areas should be designed to be quiet, pleasant and relatively spacious living areas projected from traffic hazards and the intrusion of incompatible land uses.
- (2) Permitted Uses. The following uses are permitted uses in this District:
 - a. One single family or one-two family structure. One private garage for each residential unit, not to exceed 90% of the total square footage of the residential structure. If said structure is to be located on lands re-zoned out of the Exclusive Agriculture (A-E) District, and not planned for future rural residential use on the Town's land use plan map, or similarly named map, as contained in the Town's Comprehensive Plan, said structure and the lot on which it is located shall be subject to the following:
 - 1. The residential lot does not contain soil types of Class 1, 2, or 3, Agricultural Capacity Units as indicated in the Soils Survey of Rock County, Wisconsin published by the U.S. Soil Conservation Service.
 - 2. The number of residential lots including the farmland owner, and any son, daughter, or parent lots and any nonagricultural/residential lots cannot exceed one (1) residential

- lot for each one-quarter (1/4), of one-quarter (1/4), section of land (approximately 40 acres) contained in the lot originally purchased by the current landowner.
- 3. All residential lots shall adjoin any existing residential lots that are not located on Class 1, 2, or 3 Agricultural Capability Unit Soils, or in residential clusters not located on Class 1, 2, or 3 Agricultural capability unit soils.
- 4. Each residential lot shall be part of a residential cluster designed to maximize the number of lot (determined by using the one (1) lot to forty (40) acre ratio), with an internal public road or joint driveways located on future road right-of-way connecting to the public road network.
- b. One accessory structure of up to 800 square feet, for the first 40,000 square feet of the land parcel with an additional 100 square feet being able to be added to the accessory structure size for each 10,000 square feet of the parcel above 40,000 square feet but, not to exceed 90% of the total square footage of the residential structure.
- c. Government buildings, except sewage disposal plants, garbage incinerators and buildings for the repair or storage of road building or maintenance machinery.
- d. Publicly owned parks, playgrounds, recreational and community center buildings and grounds.
- e. Pre-schools, K-12 schools, churches and their affiliated uses.
- f. Home offices.
- (3) Conditional Use. The following uses require a Conditional Use Permit be approved by the Commission prior to being established.
 - a. Educational buildings, colleges, universities, including private music and dancing schools.
 - b. Institutions of a charitable or philanthropic nature, hospitals, clinics and sanitariums. Libraries, museums, professional organizations, and fraternities, except those which provide goods and services similar to a business.
 - c. Telephone and electric transmission buildings or structures.
 - d. Community living arrangement which has a capacity for 8 or fewer persons being served by the program provided it is located at least 2,500 feet from any other such facility.
 - e. Community living arrangement having a capacity for 9-15 persons being served by the program provided that it is located at least 2,500 feet from any other facility and that the design of the structure and landscaping is compatible with the surrounding neighborhood.
 - f. Community living arrangement having a capacity for 16 or more persons provided that it is located at least 2,500 feet from any other such facility, and that it is adequately designed and landscaped to be in keeping with the neighborhood and to prevent the appearance of an institution.
 - g. Home Occupations.

(4)) Rec	uirements	for.	Permitte	d and	Conditional	Uses.
-----	-------	-----------	------	----------	-------	-------------	-------

- a. Maximum Building Height......35 ft. for residential structures
- c. Minimum Front Yard Setback on Corner Lot......50 ft. on each Road
- d. Minimum Building Rear Yard Setback......20 ft.
- f. Maximum Lot Size less than 3 acres
- h. Minimum Lot Frontage on Public Road......100 ft.
- i. Minimum Lot Frontage on Cul-du-Sac Road Bulb.........50 ft.
- j. Minimum Lot Area Single Family......40,000 sq. ft.

k.	Minimum Lot Area Per Two Family Dwelling	55,000 sq. ft.
1.	Accessory Buildings Minimum Side Yard Setback	5 ft.
m.	Accessory Buildings Minimum Rear Yard Setback	. 10 ft.
n.	Minimum Floor Area Per Family	1,200 sq. ft.
o.	Minimum Building Width	24 ft.
p.	Maximum Accessory Building Height	35 feet or not to exceed the
-	height of the principal building.	

(5) Prohibited Uses.

- a. No structure or improvement may be built, or land used in this district unless it is a Permitted Use or an approved Conditional Use in this district.
- b. Sewage disposal plants, garbage incinerators and buildings for the repair or storage of road building or maintenance machinery.
- c. Semi-tractors and trailers shall not be parked or stored in this district for periods of more than seven (7) days at a time.

ROCK COUNTY PLANNING, ECONOMIC & COMMUNITY DEVELOPMENT AGENCY 51 SOUTH MAIN STREET JANESVILLE, WI 53545

TELEPHONE: (608) 757-5587 EMAIL: PLANNING@CO.ROCK.WI.US WEB: WWW.CO.ROCK.WI.US



AGEN	CY USE ONLY
Application Number: _	LD-2021-049
Received By – Date (MM/DD/YYYY):	08/03/2021

PREL	IMINA	RY LA	ND DI	VISIO	ON	AF	PPLICAT	TION	FO	RM	
		PROF	OSED LAND	DIVISION	V CLASS	SIFIC	ATION:				
Major Land Div Subdivision Plat Req		CSM	nor Land Divi for lots 35 acres o y for lots greater	or less			fer to Adjoinir at of Survey or CSM	-		Lot Comb CSM Red	
1. Applicant has cont (if land division is to land division is feat	within Extra-T										
2. Land division is co	nsistent with	Town's Co	mprehensive	e Plan – F	uture L	and.	Use Map:			✓ Yes	□No
3. Land division area	is located in	a Farmland	d Preservatio	n zoning	district	t cert	tified by the St	tate of Wi	sconsi		☑ No
If you answered You										***************************************	
4. Land division mee				ner applic	able Fa	armla		on zoning Not App l			ment:
5. Land division will	require a zoni	ng change	•	7.00						☐ Yes	⊌ No
			APPLICAN	NT INFO	RMA	TIO	N				
6. LANDOWNER OR	I		IER REPRESE	NTATIVE						1	
a. Name:	H & L Farm					1		Telepho	ne:	608-29	0-6330
Address:	8601 E. La	rsen Rd.			City:	Jan	nesville	State:	WI	Zip:	53546
b. Name:							1	Telepho	ne:	<u> </u>	
Address:			1.4		City:			State:		Zip:	
7. AGENT (SURVEYO	R AND DEVEL	OPER)								1	
a. Surveyor name:	COMBS &	ASSOCIA	TES, INC					Telepho	one:	608-752	2-0575
Address:	109 W. MIL	WAUKE	EST		City:	JAI	NESVILLE	State:	WI	Zip:	53548
b. Developer name:				100000000000000000000000000000000000000				Telepho	one:		
Address:					City:			State:		Zip:	
8. Identify the indivi	dual from 6. o	or 7. that w	vill serve as t	he prima	ry cont	act:	☐ 6a. [6b. [•	7a.	☐ 7b.	
			PROPERT	Y INFO	RMA1	1017	N				
9.Reason for applicat Creating a 33 lot subdiv Include an explan	ision, zoned RF	2									
10. Land division are	a location:	Town of	Turtle				1/4 o	f 1	/4		
TO. Land division are	a location.	Section	3 & 10				Tax parcel nu	mber(s) -	6-19-	46.3 & 6-1	9-121
11. Land division are ✓ Yes ☐ No	If Yes,	identify:	City(s)/Villa	age of B		l Juri	sdiction (ETJ)	Area of a (City(s)	/Village:	
12. Land division are	The second secon						Cara birb			c 1 : 1	
13. Landowner's con (Square feet or a	Local/Town road										
16. Number of new/s by land division:	cres) 50.92		(Square		92	50.9)2 ar				
·	additional lots	s created	17. Future z	feet or a	cres): { new/a	dditi	onal lot(s) 18	ea: RR 3. Future	zoninį	g of paren	t lot:
	additional lots 33 trictions will k	pe placed c	17. Future z	e feet or a zoning of d by land	cres): { new/a division	dditi n: RF	onal lot(s) 18	ea: RR	zoninę	g of paren	t lot:
If Yes , identify co 20. A residential buil	additional lots 33 trictions will by venants or re ding is curren	pe placed of strictions:	17. Future z created on the land di in the land c	e feet or a zoning of d by land ivision ar division a	new/adivisionea:	dditi n: RF \ Y	onal lot(s) 18 Yes No	ea: RR 3. Future RR			
If Yes , identify co	additional lots 33 trictions will be venants or reding is current utilizes a: ent construct	pe placed of strictions: tly located Privation propos	17. Future z created on the land di in the land d te onsite wa al/plan will	e feet or a zoning of d by land ivision ar division a astewater	new/adivisionea: rea: rtreatnublic im	dditin: RF	onal lot(s) 18 les ✓ No les ✓ No system ✓ vement constr	ea: RR 3. Future RR Public servicion wil	anitar	y sewer s	
If Yes, identify co 20. A residential buil If Yes, the buildir 21. Public improvem	additional lots 33 trictions will be venants or reding is current utilizes a: ent construct	pe placed constrictions: tly located Privation proposes: Sumn	created on the land did the land of the onsite was al/plan will ther 2021	e feet or a zoning of d by land ivision ar division a astewater (n	new/adivision ea: rea: rtreatn ublic im nm/dd,	dditin: RR Y Y nent	onal lot(s) 18 les	ea: RR 3. Future RR Public servicion wil	anitar	y sewer s	
If Yes, identify co 20. A residential buil If Yes, the buildir 21. Public improvem	additional lots 33 trictions will keyenants or reding is current utilizes a: ent construct (mm/dd/yyyy) am a landowned hereby verif	pe placed of strictions: tly located Privation propose): Summ APPLICE ar applying for that I have	created on the land of the onsite was al/plan will her 2021 ANT STAT or a land divise reviewed and	e feet or a zoning of d by land ivision ar division a astewater (n EMENT	new/adivision ea: rea: rtreatn ublic im nm/dd,	dditin: RF	onal lot(s) 18 les ✓ No les ✓ No les system ✓ lement construction form, an	Public saturation will a submitted submitted	anitar I begin g as th	y sewer syn on on he primary of formation is	ystem

REVISED 8/2019

By M Con

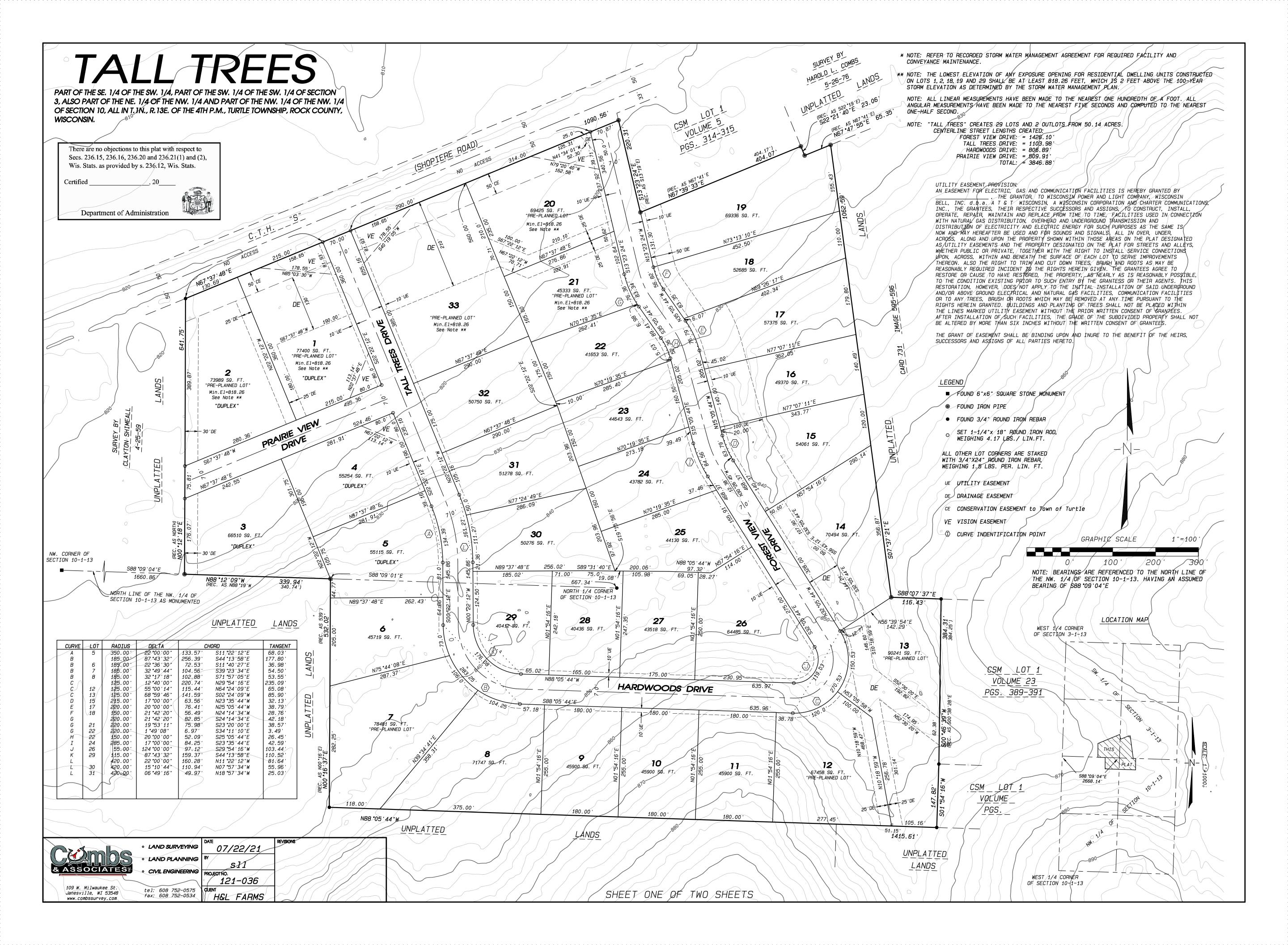
DATE: 8/3/21

APPLICATION CHECKLIST			
	Yes	No	Comment
1. Have you included a map clearly marked "PRELIMINARY PLAT OF SURVEY, CERTIFIED SURVEY MAP OR SUBDIVISION PLAT", identifying the land division area and containing all of the following information?	V		
a. Location of the land division area by section, township, and range:	V	П	
 b. Approximate location and dimension of all EXISTING streets and property lines, 			
including name and ownership (if applicable), in and adjacent to the land division area:	V		
c. EXISTING/PROPOSED County, Town, and City/Village (if applicable) zoning designations of all EXISTING/PROPOSED lot(s) and outlot(s), in and adjacent to the land division area:	V		
d. Approximate location and dimension of all PROPOSED lot(s), outlot(s) and f blocks(s), numbered for reference, in the land division area:	V		
e. Indication of all PROPOSED lot(s) and outlot(s) use if other than single-family residential, in the land division area:	V		
f. Distance from all PROPOSED lot(s) and outlot(s) point of beginning to section corner or quarter corner, in the land division area:	V		
g. Approximate location, dimension (if applicable), and name (if applicable) of all of the following, whether EXISTING or PROPOSED, in the land division area:	V		
(1) Buildings:	V	井	
(2) Streets, alleys, and public ways: (3) Driveways:	V	片	
(4) Rail lines:	₽ ₽		
(5) Private water wells or water supply systems:	Image: second control of the control	H	
(6) Private waste wastewater treatment systems or public sanitary sewer		ш	
systems:	V		
(7) Any other public utilities:	V		
(8) Easements (Utility, drainageway, pedestrian way, etc.):	V	Ħ	*****
(9) Vegetative land cover type:	V		
(10) Environmentally sensitive areas (Floodplain, steep slope, etc.):	V		
(11) Productive agricultural soils, cultural resources, and woodlands:	V		-
(12) Surface water features:	V		
(13) Drainageways:	V		
(14) Detention or retention areas:	V		
(15) Cemeteries:	V		
(16) Bridges/culverts:	V		
(17) Rock outcroppings:	V		
h. Approximate location, dimension, name (if applicable), and purpose of all dedicated public parks or outdoor recreation lands, or any other public or private reservation, including any conditions, in the land division area:	V		
i. Preliminary concept for connection with existing public sanitary sewer and water supply system or an alternative means of providing water supply and treatment and disposal of sewage, in the land division area:	V		
j. Preliminary concept for collecting and discharging stormwater, in the land division area:	V		
k. Scale, north arrow, and date of creation:	V		
I. Any other information required by the Agency:		Ħ	
2. Has the map been prepared at a scale not to exceed two hundred (200) feet to the			
inch, with the map pages numbered in sequence if more than one (1) page is	V		
required, and total map pages identified on each page?			
3. Has the map been prepared by a land surveyor licensed in Wisconsin?	V		
4. Have you provided all required application form information and has the required party signed this application form?	V		
5. Have you included a hard copy of this application form and the map, an electronic copy of the map in a format compatible with the Agency's Geographic Information System (GIS), and the application fee?	V		

PLEASE SEND VIA POSTAL MAIL, OR HAND-DELIVER, THIS FORM, A HARD COPY AND ELECTRONIC COPY OF THE PRELIMINARY MAP, AND THE APPLICATION FEE TO:

ROCK COUNTY PLANNING, ECONOMIC & COMMUNITY DEVELOPMENT AGENCY 51 N. MAIN ST.

JANESVILLE, WI 53545



To: Planning and Development Committee

Deborah Bennett - Clerk - Town of Turtle

Andrew Baker – Planning Director – Rock County

From: Chris Munz-Pritchard – Senior Planner – Rock County

Date: August 31, 2021

Summary of Request					
Requested Approvals:	Minor Land Division #LD 2021 054				
Location:	Tax ID: 038 001104 Parcel Number: 6-19-109				
Town:	Turtle				
Zoned:	Exclusive Agricultural District (A-E)				
Future Land Use:	Agricultural				

The proposed minor land division is located in the Town of Turtle. The proposed Certified Survey Map (CSM) is making two lots out of an existing 56.87 acres (+/-). The parcels will have lot 1 with 4.123 acres (+/-), leaving the original lot with 52.747 acres (+/-).

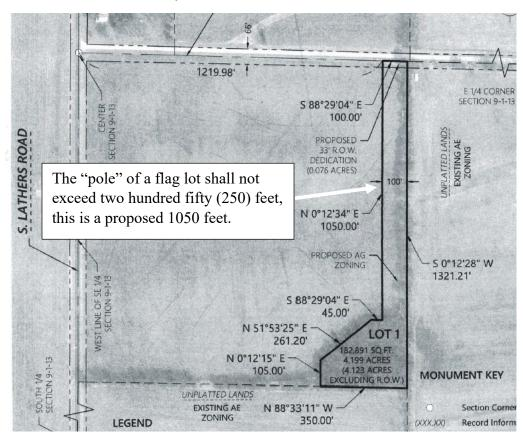


This is a proposed flag lot, per Rock County Chapter 4 Part 1, Land Division Development.

Sec. 4.107. Flag lot – A lot whose width at the building site far exceeds its street frontage, containing both a "pole", a long, narrow strip of land utilized solely to provide vehicular access to the building site, and a "flag", containing the building site.

Sec. 4.116 (2)(e) Flag lots shall be allowed only in special circumstances when various factors render creation of a more proportionate lot, in length and width, unachievable. The "pole" of a flag lot shall not exceed two hundred fifty (250) feet in length unless additional length is needed to either avoid significant degradation or depletion of ESA* cultural resources, productive agricultural soils, and/or woodlands, or disruption of efficient agricultural operations. The "pole" shall be used exclusively for vehicular access with specified improvements including landscaping, fencing, utilities, mailboxes, and signs also permitted on the "pole". The "pole" shall maintain a minimum width of one hundred (100) feet for all lots without access to a connection to a public sanitary sewer system, and fifty (50) feet for all lots with access to a connection to said system, for the entire length of the "pole". No "pole" shall be located within two hundred (200) feet of another on the same side of the street unless said "poles" utilize a joint driveway.

*Environmentally Significant Area (i.e. Floodplain, Wetlands, Shallow Bedrock, Steep Slopes, Groundwater Protection Area, etc)



Recommendation

After reviewing the CSM the following are recommended:

Specific P&D Approval is required for Lot 1 based on the "pole". The "pole" area is 1050 (+/-) feet in length, however the max length per ordinance is 250 feet in length. This area needs to be reduced unless otherwise approved by the P&D Committee based on the Ordinance exceptions noted above. Based on review of historical air photos, the intended building site in the corner of the property has been wooded and not cropped for decades. Therefore, approval as presented could be justified as a way to "either avoid significant degradation or depletion of ESA* cultural resources, productive agricultural soils, and/or woodlands, or disruption of efficient agricultural operations" (emphasis added).

If Lot was is approved as presented, the following conditions of approval are recommended.

- 1. Note on Final CSM "No buildings which produce wastewater are allowed on Lots 1 until acceptable means of wastewater disposal is approved by the necessary governmental agencies".
- 2. The minor land division falls under extraterritorial jurisdiction of the City of Beloit and may need additional approvals.
- 3. Existing easements shall be shown and proposed utility easement(s) shall be placed on lots as requested by utility companies (where applicable).
- 4. The lot does not meet the minimum lot size of 35 acres in the A-E zoning district. The town will need to re-zone the lots to meet the town zoning district's requirements.
- 5. Final CSM shall be submitted to and approved by the Agency within one year after preliminary approval.
- 6. Final CSM shall be recorded with the Rock Co. Register of Deeds within 6 months of final approval.





ROCK COUNTY PLANNING, ECONOMIC & COMMUNITY DEVELOPMENT AGENCY **51 SOUTH MAIN STREET** JANESVILLE, WI 53545

TELEPHONE: (608) 757-5587 EMAIL: PLANNING@CO.ROCK.WI.US WEB: WWW.CO.ROCK.WI.US



AGENCY USE ONLY

Application Number: LD ZoZI 054

AG

Application Number

Received By – Date

(MM/DD/YYYY):

PRELIMINARY	LAND DIVISION	I APPLICATIO	N FORM

			POSED LAND D		es L			u O		
Major Land Div Subdivision Plat Req		✓ Min CSM	nor Land Divisi for lots 35 acres or ey for lots greater th	ion T	ransf		ining Owne r CSM	r	Lot Comb	
1. Applicant has cont (if land division is land division is fea	within Extra-T	Rock Coun	ty Planning, Ec	conomic & Cor						
2. Land division is co	2. Land division is consistent with Town's Comprehensive Plan – Future Land Use Map:							□No		
3. Land division area						ified by th	e State of W	/iscons	in: Yes	✓ No
If you answered Y 4. Land division mee						nd Preserv	vation zonin	g distri	ct require	ment:
5. Land division will							☐ Not Ap	_	e 🗌 Yes	□ No
5. Land division will	require a zoili	ing change	APPLICANT	T INICODNA	TIO	N			✓ Yes	No
6. LANDOWNER OR	ALITHORIZED	LANDOWN			(TIO	1				
a. Name:	T		ug Hasseler	IATIVL			Telepl	none:		
Address:	8013 S. Lat			City:	Bel	oit	State:	WI	Zip:	53511
b. Name:	0010 0. Lai	11013 1100	,	City.	DO	Oit	Telepl		Zip.	00011
Address:				City:	T		State:		Zip:	
7. AGENT (SURVEYO	DR AND DEVEL	OPER)							1 1	
a. Surveyor name:	Jeff Garde		erman				Telepl	none:	(608) 36	55-4464
Address:	2857 Bartel	lls Drive		City:	Bel	oit	State:	WI	Zip:	53511
b. Developer name:	Brad Hasse			· · · · · · · · · · · · · · · · · · ·		out round	Telep	none:		16-4059
Address:				City:			State:		Zip:	
	idual from 6	or 7 that v	will serve as the		to et:	☐ 6a.		√ 7a.		
8. Identify the indivi			PROPERTY	'INFORMA	TIOI	J				
9.Reason for applicate Divide off wooded area Include an explan	tion:	ownership 100' width fo	PROPERTY o transfer	INFORMA Farm consolid s for residential	TION lation purpo	Createses.	te Conformi	ng Lot		
9.Reason for applicate Divide off wooded area Include an explan	tion: ☐Sale/o with minimum a nation of the p	ownership 100' width fo	PROPERTY of transfer Interpretation of the property of the pro	INFORMA Farm consolid s for residential	TION lation purpo	Createses.	te Conformi ncluded or	ng Lot	Adjust	
9.Reason for applicate Divide off wooded area Include an explan 10. Land division area	tion: Sale/o with minimum relation of the presented and the presented are allocation:	ownership 100' width for opposal a Town of Section 9	PROPERTY of transfer Interpretation of transfer	INFORMA Farm consolid s for residential y other consi	TION lation purpo derat	Oses. NW 1/4 Tax parce	te Conformi ncluded or 4 of SE I number(s)	ng Lot a 1/4 - Part	Adjust	form.
9.Reason for applicate Divide off wooded area Include an explan	tion: Sale/o with minimum o nation of the p ea location: ea is located w	ownership 100' width for opposal a Town of Section 9	PROPERTY of transfer Interpretation of transfer	INFORMA Farm consolid s for residential y other consi	TION lation purpo derat	Oses. NW 1/4 Tax parce	te Conformi ncluded or 4 of SE I number(s)	ng Lot a 1/4 - Part	Adjust	form.
9.Reason for applicate Divide off wooded area Include an explanuation and Division area. 10. Land division area.	with minimum mation of the present is located with Yes, ea is located acres in the control of the present is located acres in the control of the present in the control of the control of the present in the control of the c	ownership 100' width for proposal a Town of Section 9 vithin the Eidentify: djacent to	PROPERTY of transfer Interpretation of transfer Interpretation of transfer Interpretation of transfer Interpretation of the control of the co	I Plat Approva	TION lation purpo derat	Notes of the second of the sec	te Conformi ncluded or 4 of SE I number(s)	ng Lot 1/4 - Part	Adjust	form.
 9.Reason for applicate Divide off wooded area Include an explanate and the second of the s	with minimum anation of the present is located with Yes, ea is located according to the present is loc	ownership 100' width for opposal a Town of Section (vithin the Elidentify: djacent to	PROPERTY of transfer	I Plat Approvage of Beloit apply): unty highway sion area	TION lation purpo derat	N Create Sees. NW 1/4 Tax parce Sediction (E	te Conformi ncluded or 4 of SE I number(s) TJ) Area of a	ng Lot 1/4 - Part a City(s	Adjust pplication of 6-19-1)/Village:	form.
 9.Reason for applicate Divide off wooded area Include an explanate and the properties of the	with minimum mation of the parallel states and the parallel states are states	Town of Section 9 identify: djacent to I/Town rose	PROPERTY of transfer	INFORMA Farm consolid s for residential y other consi I Plat Approva ge of Beloit apply): unty highway sion area feet or acres):	TION lation purpo derai	NW 1/4 Tax parce sdiction (E	te Conformi ncluded or 4 of SE I number(s) TJ) Area of a nighway Current zo area: AE	ng Lot 1/4 - Part a City(s	Adjust polication of 6-19-1 //Village:	form.
9.Reason for applicate Divide off wooded area Include an explan 10. Land division are	with minimum reation of the present is located with the sea is located with the present in the present is located and it	Town of Section 9 identify: djacent to I/Town rose	PROPERTY of transfer	I Plat Approvage of Beloit apply): unty highway sion area seet or acres):	TION lation purpo derat al Juris 4.2+/	N Create Sees. NW 1/4 Tax parce Sediction (E	te Conformi ncluded or 4 of SE I number(s) TJ) Area of a nighway Current zo area: AE	ng Lot 1/4 - Part a City(s	Adjust polication of 6-19-1 //Village:	form.
9.Reason for applicate Divide off wooded area Include an explan 10. Land division are	with minimum anation of the presentation of the presentation: The area is located with the presentation of the presentation o	Town of Section (sidentify: djacent to I/Town roserty area s created be placed of	PROPERTY of transfer	INFORMA Farm consolid s for residential y other consider I Plat Approva ge of Beloit apply): unty highway sion area feet or acres): oning of new/a by land division	TION lation purpo derat al Juris 4.2+/ additi on: AG	N Create Sees. NW 1/4 Tax parce Sediction (E	te Conformi noluded or 4 of SE I number(s) TJ) Area of a nighway Current zo area: AE 18. Futur AE	ng Lot 1/4 - Part a City(s	Adjust polication of 6-19-1 //Village:	form.
9.Reason for applicate Divide off wooded area Include an explan 10. Land division are	with minimum anation of the present is located we will be called an it is located and it is located an	Town of Section 9 Vithin the Eidentify: djacent to I/Town roserty area s created be placed of strictions: attly located	PROPERTY of transfer	INFORMA Farm consolid s for residential y other consider I Plat Approva ge of Beloit apply): unty highway sion area feet or acres): oning of new/a by land division rision area: vision area:	A.2+/ addition: AG	NW 1/4 Tax parce sdiction (E State h - acres onal lot(s) fes V No	te Conformi ncluded or 4 of SE I number(s) TJ) Area of a nighway Current zo area: AE 18. Futur AE O	ng Lot 1/4 - Part a City(s	Adjust polication of 6-19-7)/Village: S. highwar f land divising of paren	form.
9.Reason for applicate Divide off wooded area Include an explan 10. Land division are	with minimum anation of the presentation of the presentation of the presentation: The area is located with the presentation of the presentation o	Town of Section 9 Aithin the Eidentify: djacent to I/Town roserty area s created be placed ostrictions: otly located	PROPERTY of transfer	INFORMA Farm consolid s for residential y other consider I Plat Approva ge of Beloit apply): unty highway sion area feet or acres): oning of new/a by land division rision area: tewater treat	al Juris	NW 1/4 Tax parce sdiction (E State h - acres onal lot(s) fes No	te Conformi ncluded or 4 of SE I number(s) TJ) Area of a nighway Current zo area: AE 18. Future AE O Public	ng Lot 1/4 - Part City(s Uning or	Adjust pplication of 6-19-1 //Village: S. highwa f land divis g of paren ry sewer s	form.
9.Reason for applicate Divide off wooded area Include an explan 10. Land division are	with minimum ration of the praction of the praction of the practical structure and the	Town of Section 9 Vithin the Edidentify: djacent to I/Town roserty area sereated be placed of estrictions: intly located tion proposition proposition	PROPERTY of transfer	INFORMA Farm consolid s for residential y other consider I Plat Approva ge of Beloit apply): unty highway sion area feet or acres): oning of new/a by land division rision area: vision area:	A.2+/ addition: AG	Create State Property of the State Property	te Conformi ncluded or 4 of SE I number(s) TJ) Area of a nighway Current zo area: AE 18. Future AE O Public	ng Lot 1/4 - Part City(s Uning or	Adjust pplication of 6-19-1 //Village: S. highwa f land divis g of paren ry sewer s	form.
9.Reason for applicate Divide off wooded area Include an explan 10. Land division are 11. Land division are 12. Land division are (Square feet or a 16. Number of new/by land division: 19. Covenants or result Yes, identify co 20. A residential built Yes, the buildi 21. Public improvem	with minimum ration of the praction of the praction of the practical structure and the	Town of Section 9 Vithin the Edidentify: djacent to I/Town roserty area secreated be placed of strictions: otly located to Privation proposity): N/A	PROPERTY of transfer	INFORMA Farm consolid s for residential y other consider I Plat Approva ge of Beloit apply): unty highway sion area feet or acres): oning of new/a by land division rision area: tewater treat 22. Public in (mm/do	al Juris 4.2+/ addition: AG	NOTIONS NOT INCOME. NW 1/4 Tax parce. Sdiction (E. State H. - acres. onal lot(s) es. V No. system. vement co. y): N/A	te Conforminate Co	ng Lot 1/4 - Part City(s Uning or	Adjust pplication of 6-19-1 //Village: S. highwa f land divis g of paren ry sewer s	form.
9.Reason for applicate Divide off wooded area Include an explan 10. Land division are 11. Land division are 12. Land division are (Square feet or a 16. Number of new/by land division: 19. Covenants or result Yes, identify co 20. A residential built Yes, the buildi 21. Public improvem	with minimum anation of the present construct (mm/dd/yyyy	Town of Section 9 Vithin the Edidentify: djacent to I/Town roserty area as created be placed of estrictions: attly located the privation proposity; by N/A APPLICATE APPLICATE THE PRIVATE TH	ringress/egress along with any Turtle 9-1-13 Extra-Territoria City(s)/Villag (check all that ad Cou 14. Land divis (Square f 17. Future zo created le on the land division th	INFORMA Farm consolides for residentially other consideration of the con	A.2+/ addition: AG mproved/yyyy	State h State h Create State h State h State h State h State h State h NO State h NO State h NO State h State h A STATE A STATE CRES NO CRES CRES CRES NO CRES	te Conformination included on the second of	ng Lot 1/4 - Part City(s U. oning of e zoning sanita vill beg	Adjust pplication of 6-19-7 //Village: S. highwa f land divis g of paren ry sewer s in on he primary nformation	form. 109 y sion t lot: ystem
9.Reason for applicate Divide off wooded area Include an explan 10. Land division are	with minimum anation of the present construct (mm/dd/yyyy) am a landowned on hereby verifuments, and that	Town of Section 9 Vithin the Edidentify: djacent to I/Town rownerty area serted be placed of estrictions: only located to privation proposity): N/A APPLICATE APPLICAT	ringress/egress along with any Turtle 9-1-13 Extra-Territoria City(s)/Villag (check all that ad Cou 14. Land divis (Square f 17. Future zo created le on the land division th	INFORMA Farm consolides for residentially other consideration of the con	A.2+/ addition: AG mproved/yyyy	State h State h Create State h State h State h State h State h State h NO State h NO State h NO State h State h A STATE A STATE CRES NO CRES CRES CRES NO CRES	te Conforminate Co	ng Lot 1/4 - Part City(s U. oning of e zoning sanita vill beg	Adjust pplication of 6-19-7 //Village: S. highwa f land divis g of paren ry sewer s in on he primary nformation	form. 109 y sion t lot: ystem
9.Reason for applicate Divide off wooded area Include an explan 10. Land division are 11. Land division are 12. Land division are (Square feet or a 16. Number of new/by land division: 19. Covenants or res If Yes, identify co 20. A residential bui If Yes, the buildi 21. Public improvem be submitted by I, as the undersigned, for said landowner. I	with minimum anation of the present construct (mm/dd/yyyy) am a landowned on hereby verifuments, and that	Town of Section 9 Vithin the Edidentify: djacent to I/Town rownerty area serted be placed of estrictions: only located to privation proposity): N/A APPLICATE APPLICAT	ringress/egress along with any Turtle 9-1-13 Extra-Territoria City(s)/Villag (check all that ad Cou 14. Land divis (Square f 17. Future zo created le on the land division th	INFORMA Farm consolides for residentially other consideration of the con	A.2+/ addition: AG mproved/yyyy	State h State h Create State h State h State h State h State h State h NO State h NO State h NO State h State h A STATE A STATE CRES NO CRES CRES CRES NO CRES	te Conformination included on the second of	ng Lot 1/4 - Part City(s U. oning of e zoning sanita vill beg	Adjust pplication of 6-19-7 //Village: S. highwa f land divis g of paren ry sewer s in on he primary nformation	form. 109 y sion t lot: ystem

APPLICATION CHECKLIST			
	Yes	No	Comment
1. Have you included a map clearly marked "PRELIMINARY PLAT OF SURVEY, CERTIFIED SURVEY MAP OR SUBDIVISION PLAT", identifying the land division area	V		
and containing all of the following information?			
a. Location of the land division area by section, township, and range:	√		
b. Approximate location and dimension of all EXISTING streets and property lines, including name and ownership (if applicable), in and adjacent to the land division area:	7		
c. EXISTING/PROPOSED County, Town, and City/Village (if applicable) zoning designations of all EXISTING/PROPOSED lot(s) and outlot(s), in and adjacent to the land division area:	V		
d. Approximate location and dimension of all PROPOSED lot(s), outlot(s) and blocks(s), numbered for reference, in the land division area:	V		
e. Indication of all PROPOSED lot(s) and outlot(s) use if other than single-family residential, in the land division area:	V		
f. Distance from all PROPOSED lot(s) and outlot(s) point of beginning to section corner or quarter corner, in the land division area:	V		
g. Approximate location, dimension (if applicable), and name (if applicable) of all of the following, whether EXISTING or PROPOSED, in the land division area:	V		
(1) Buildings:			
(2) Streets, alleys, and public ways:			
(3) Driveways: (4) Rail lines:	님	V	
(4) Rail lines:(5) Private water wells or water supply systems:	님	✓	
(6) Private water wens or water supply systems. (6) Private onsite wastewater treatment systems or public sanitary sewer			
systems:		\checkmark	
(7) Any other public utilities:	П	V	
(8) Easements (Utility, drainageway, pedestrian way, etc.):		V	
(9) Vegetative land cover type:	✓		Wooded
(10) Environmentally sensitive areas (Floodplain, steep slope, etc.):		√	
(11) Productive agricultural soils, cultural resources, and woodlands:	V		
(12) Surface water features:		√	
(13) Drainageways:		V	
(14) Detention or retention areas:	 		
(15) Cemeteries:	片	✓	
(16) Bridges/culverts:	片片	✓	
(17) Rock outcroppings:		A	
h. Approximate location, dimension, name (if applicable), and purpose of all dedicated public parks or outdoor recreation lands, or any other public or private reservation, including any conditions, in the land division area:		V	
i. Preliminary concept for connection with existing public sanitary sewer and water supply system or an alternative means of providing water supply and treatment and disposal of sewage, in the land division area:		V	
j. Preliminary concept for collecting and discharging stormwater, in the land division area:		V	
k. Scale, north arrow, and date of creation:	V		
I. Any other information required by the Agency:	V		
2. Has the map been prepared at a scale not to exceed two hundred (200) feet to the			300' scale used to show
inch, with the map pages numbered in sequence if more than one (1) page is required, and total map pages identified on each page?		7	entire parent parcel.
3. Has the map been prepared by a land surveyor licensed in Wisconsin?	V		
4. Have you provided all required application form information and has the required party signed this application form?	V		
5. Have you included a hard copy of this application form and the map, an electronic copy of the map in a format compatible with the Agency's Geographic Information System (GIS), and the application fee?	V		

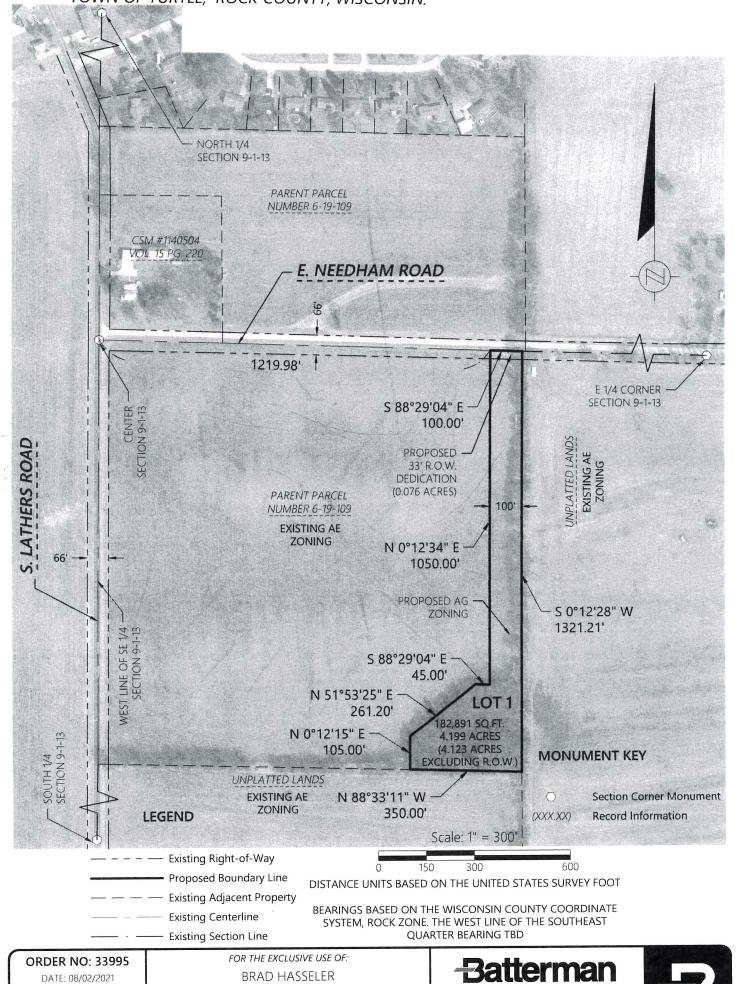
PLEASE SEND VIA POSTAL MAIL, OR HAND-DELIVER, THIS FORM, A HARD COPY AND ELECTRONIC COPY OF THE PRELIMINARY MAP, AND THE APPLICATION FEE TO:

ROCK COUNTY PLANNING, ECONOMIC & COMMUNITY DEVELOPMENT AGENCY 51 N. MAIN ST.

JANESVILLE, WI 53545

PRELIMINARY CERTIFIED SURVEY MAP

OF BEING PART OF THE NW 1/4 OF THE SE 1/4 OF SECTION 9, T. 1 N., R. 13 E., OF THE 4TH P.M., TOWN OF TURTLE, ROCK COUNTY, WISCONSIN.



ADDRESS CITY, WI ZIP

Beloit Wisconsin 53511

www.rhbatterman.com

2857 Bartells Drive

608.365.4464

FIELD CREW: TBD

DRAWN BY: LMB

SHEET 1 OF 1

ROCK COUNTY

COMMITTEE REVIEW REPORT WITH DESCRIPTION

08/30/2021

FOR THE MONTH OF AUGUST 2021

Account Number	Account Name	PO#	Check Date	Vendor Name	Description	Inv/Enc Amt
10-1720-0000-63103	Legal Forms	P2100721	08/12/2021	US BANK	RP ASSESSMENT ROLL SUP	17.12
					Real Property Descripton PROG TOTAL	17.12
10-1721-0000-64200	Training	P2101687	08/05/2021	ENVIRONMENTAL SYST	EMS RESEARCH ARCGIS TRAIN 3 DAY JB	2,250.00
					Land Records PROG TOTAL	2,250.00
I have reviewed the preceding payments in the total amount of \$2,267.12						
Date:			Dept Head _			
		Com	mittee Chair _			

ROCK COUNTY

COMMITTEE REVIEW REPORT WITH DESCRIPTION

08/30/2021

FOR THE MONTH OF AUGUST 2021

Account Number	Account Name	PO#	Check Date	Vendor Name	Description	Inv/Enc Amt
64-6400-0000-63100	Office&Misc Exp					
		P2100296	08/19/2021	US BANK	OFFICE SUPPLIES & BOOKS	150.02
64-6400-0000-63200	Pubs/Subs/Dues			NACES AND A		202.00
		P2100296	08/19/2021	US BANK	APA MEMBERSHIP	366.00
					Planning PROG TOTAL	516.02
64-6470-0000-63110	Admin Expense					
		P2100295	08/12/2021	RSM US LLP	ACCOUNTING FOR SMALL BUSINESS	220.50
		P2100296	08/19/2021	US BANK	RSM & QUICKBOOKS FOR SBL	104.89
					Small Business Loan Program PROG TOTAL	325.39
I have reviewed the	e preceding paym	ents in the	total amount o	f \$841.41		
Date:			Dept Head			

I have reviewed the preceding	g payments in the total amount of \$841.41	
Date:	Dept Head	
	Committee Chair	