# Wisconsin River Rail Transit Commission

PO Box 262 · 20 S Court Street · Platteville, Wisconsin 53818

Alan Sweeney, Chair · Commission Office Phone 608.342.1637 · Fax 608.342.1220 · Website <u>www.wrrtc.org</u> MEMBER COUNTIES: CRAWFORD · DANE · GRANT · GREEN · IOWA · JEFFERSON · ROCK · SAUK · WALWORTH · WAUKESHA

SUBJECT:Friday, August 6th, 2021 Meeting AgendaTO:Wisconsin River Rail Transit Commissioners & Other Interested PersonsFROM:Matthew Honer, WRRTC Administrator

## Wisconsin River Rail Transit Commission

Meeting Friday, August 6<sup>th</sup>, 2021 @ 10 AM

Village of Merrimac Hall

100 Cook Street, Merrimac, WI 53561

WRRTC's Schedule of Meetings:

2021
January 8 <sup>th</sup>
February 5 <sup>th</sup>
March 5 <sup>th</sup>
April 9 <sup>th</sup>
May 7 <sup>th</sup>
June 4 <sup>th</sup>
July 9 <sup>th</sup>
August 6 <sup>th</sup>
September 10 <sup>th</sup>
October 8 <sup>th</sup>
November 5 <sup>th</sup>
December 10 <sup>th</sup>

**NOTE:** The WRRTC's meetings are **usually** held at 10:00 AM on the **first Friday** <u>after the first Tuesday</u> of the **month** at the **Dane County Highway Building** in Madison, WI. If you plan to attend a WRRTC meeting and require specific accommodations, please contact the Administrator at least 3 days in advance of the meeting at 608-342-1637.

# Wisconsin River Rail Transit Commission

## Amended Agenda

Meeting - Friday, August 6<sup>th</sup>, 2021 @ 10 AM Village of Merrimac Hall, 100 Cook Street, Merrimac, WI 53561

- 10 minutes estimated | Action Items
- **1.** 10:00 AM**Call to Order** Alan Sweeney, Chair
- 2. Roll Call. Establishment of Quorum Matt Honer, Admin.
- 3. Action Item. Certification of Meeting's Public Notice Noticed by Admin.
- 4. Action Item. Approval of Agenda Prepared by Admin.
- 5. Action Item. Approval of draft July 2021 Meeting Minutes
- 6. Updates. Public Comment Time for public comment may be limited by the Chair
- 7. Updates. Announcements by Commissioners No Discussion Permitted

#### **REPORTS & COMMISSION BUSINESS**

8.

11.

10 minutes estimated | Update and Action Items

- WRRTC Financial Report Jeff Huttenburg, Treasurer.
  - Treasurer's Report and Payment of Bills.

#### 10 minutes estimated | Update

- 9. Wisconsin & Southern Railroad's Report on Operations Ken Lucht and Roger Schaalma, WSOR
  - Update on Monthly Maintenance Activities
  - Update on Capital Projects
  - 10 minutes estimated | Update
- **10.** WisDOT Report Lisa Stern, WisDOT
  - Update on Property Issues
    - Other Issues/Topics
  - 5 minutes estimated | Update
  - WRRTC Communications and Administrator's Report Honer, Admin.
    - Communications

Project Updates

#### 10 minutes estimated | Possible Action Item

12. Discussion and Possible Action on WRRTC Meeting Schedule. – Susan Storti, Iowa County.

5 minutes estimated | Action Item

**13.** Discussion and Action on Utility Permits in the Village of Spring Grove, IL and Solon Mills, IL. – Honer, Admin.

15 minutes estimated | Action Item

**14.** Discussion and Possible Action on 2022 Budget – Huttenburg, Treasurer and Honer, Admin.

10 minutes estimated | Presentation

- **15. Presentation on Merrimac Bridge Rehabilitation –** *Presenters may include Lucht, Schaalma, and Stern.*
- 16. Action Item. Adjournment

- Other Issues/ Topics
  - Update on Business Development
  - Update on Grant Funding and Projects

#### WRRTC JULY 2021 MEETING MINUTES - DRAFT FOR APPROVAL

#### Wisconsin River Rail Transit Commission Commission Meeting – Friday, July 9<sup>th</sup>, 2021 at 10:00 am Jefferson County Highway Department, 1425 S Wisconsin Drive, Jefferson, WI and via Zoom

1. 10:01 AM Call to Order – Alan Sweeney, Chair

#### 2. Roll Call. Establishment of Quorum – Matt Honer, Admin

	Carl Orr, 2 <sup>nd</sup> Vice Chair	X		Mary Roberts	Absent
Crawford	Derek Flansburgh	Absent	Jefferson	John Kannard	X
Crawford	Tom Cornford	X	Jenerson	Kathy Bahner	X
				Karl Zarling, Alternate	Absent
	Kevin Potter	X*		Russ Podzilni	Х
Dane	Jeff Huttenburg, Treasurer	X	Rock	Wayne Gustina	X
	Chris James, 1 <sup>st</sup> Vice Secretary	X*		Alan Sweeney, Chair	Х
	Gary Ranum	X		Brian Peper	X
Cront	Mike Lieurance	X	Could	Dave Riek, 2 <sup>nd</sup> Vice Treasurer	X
Grant	Robert Scallon, 1 <sup>st</sup> Vice Chair	Excused	Sauk	Marty Krueger	X
				Tim McCumber, Alternate	X*
	Harvey Kubly, 1 <sup>st</sup> Vice Treasurer	Excused		Al Stanek	Absent
Green	Oscar Olson	X*	Walworth	Richard Kuhnke, 2 <sup>nd</sup> Vice Secretary	Х
	John Buol	Absent		Allan Polyock	X
	Charles Anderson, Secretary	X		Dick Mace	X
lowa	Kate Reimann	X*	Waukesha	Richard Morris	X
	Susan Storti	X*		Karl Nilson, 3 <sup>rd</sup> Vice Treasurer	X*

\* Indicates ZOOM attendance.

Commission met quorum.

#### Others present for all or some of the meeting:

<ul> <li>Ken Lu</li> </ul>	ucht, Roger Schaalma – WSOR		•	Lisa Stern, Josh Cotter, Jen Murray – WisDOT
<ul> <li>Jaynel</li> </ul>	llen Holloway, Andrew Beyer – City of Watertown		•	Alan Anderson – Pink Lady RTC
Action Item.	Certification of Meeting's Public Notice – Notic	ced by H	loner.	

3.	Action Item.	Certification of Meeting's Public Notice – Noticed by Honer.
	0	Motion to approve meeting's public notice – Cornford/Morris. Passed Unanimously.
4.	Action Item.	Approval of Amended Agenda – Prepared by Honer.
	0	Motion to approve the amended agenda. Podzilni/Kannard. – Passed Unanimously.
5.	Action Item.	Approval of draft June 2021 Meeting Minutes – Prepared by Honer.
	0	Motion to approve the draft June 2021 meeting minutes with minor clarifications and modifications. Mace/Gustina. Passed Unanimously.
6.	Updates.	<b>Public Comment</b> – Time for public comment may be limited by the Chair.
No	Public Comment.	

7. Updates. Announcements by Commissioners

No Announcement by Commissioners.

#### **REPORTS & COMMISSION BUSINESS**

#### 8. Presentation on Watertown Subdivision Stormwater Issues – Joshua Cotter- Railroad Engineer, WisDOT

Cotter presented on the stormwater issues of the Watertown subdivision. The issue exists in the City of Watertown where increased development has resulted in the flooding and silting of the corridor. Jaynellen Holloway, engineer for the City of Watertown discussed the measures that the City of Watertown will be undertaking. It was discussed that WSOR, WisDOT, and the City of Watertown will be taking an incremental approach to addressing the flooding and silting of the railroad corridor.

#### 9. Discussion and Possible Action on WRRTC Insurance Policy – Honer, Admin.

Honer gave a background on the process to update the insurance policy and stated he is asking the Commission to approve the policy as presented as well as determine if they would like to add terrorism coverage to the policy.

#### WRRTC JULY 2021 MEETING MINUTES - DRAFT FOR APPROVAL

- Motion to deny terrorism coverage policy. Nilson/Kannard. Passed. Anderson Opposed.
- Motion to approve renewing the WRRTC Insurance Policy as presented. Nilson/Anderson.
- Motion to Amend previous motion to research if the Commission is included as a landowner within the policy. Anderson/Mace. Passed Unanimously.
- Motion to approve the motion as amended. Passed Unanimously.

#### **10.** WRRTC Financial Report – Huttenburg, Treasurer.

Huttenburg reported on the two bills for payment and the revenue and expense report.

o Motion to approve the Treasurer's Report and payment of bills. Krueger/Anderson. Passed Unanimously.

#### 11. Wisconsin & Southern Railroad's Report on Operations – Ken Lucht, Roger Schaalma – WSOR

Lucht reported the trespass law was not included in the budget and he does not expect it to move forward. Lucht reported Gov. Evers had a proposal for local communities to have eminent domain for no motorized vehicles which was also not included in the budget and railroad personal property tax was not included in the state budget. WSOR is planning to build a new locomotive shop in Janesville. The current shop is over 150 years old and is in poor condition and not adequate for modern needs. The existing roundhouse will be repurposed. WSOR has a design for the new shop that Watco used previously and are very happy with. The City of Janesville is in favor of the proposal. The proposed land for the new shop is owned by WisDOT, so WSOR will likely be coming to the Commission and WisDOT to discuss a purchase of WisDOT land.

Lucht reported on a trespassing issue on the Cottage Grove Subdivision, where people are taking a shortcut between the capital city bike path and the residential area. WSOR will be installing no trespassing measures in the location. McCumber thanked WSOR for their work in the town of Merrimac reporting a fire.

Schaalma reported a contractor is on site for the Reedsburg phase 1 project. WSOR awarded contracts for 10 grade crossings on the Reedsburg Sub. and WSOR is seeking to award ballast work on the Reedsburg Sub. Waukesha Sub. CWR should be received in July and a bid is out to install the rail. Lunda (contractor) is working on bridge A-494 (Fox Lake Sub.). Two of 9 bridges projects have been awarded to contractors on the Prairie Sub. The remining seven (culverts) will be advertised in the near future. Merrimac Phase 3 is still working through funding agreements. Tie Installation will take place in July on the Madison Sub. Clayton Rd in Fitchburg is officially closed. Bridge inspections are ongoing. The geometry car is scheduled for early August.

Anderson asked about the accident in Bagley, Lucht stated it was a BNSF train. Orr added that it was the result of trespassing. Mace asked if the recent DNR acquisition of land near Devils Lake will assist with issues of trespass. There was no indication that the addition of land will assist with issues of Trespass.

#### **12.** WisDOT Report – Lisa Stern, Todd, Jen. - WisDOT.

Stern stated the approved budget includes \$20M in the FRPP budget, same as prior budget. The Merrimac Bridge is still in conversations with the FRA to finalize the details of the funding agreement. Jen Murray introduced herself to the Commission.

#### 13. WRRTC Correspondence/Communications and Administrator's Report – Honer, Admin.

Honer provided an update and requested additional information from the Commissioners on in-person meeting locations as the Dane County Highway Garage is not available in August. Honer stated the Commission will be returning to holding in-person meetings. Ranum asked if it is possible to have a Zoom contingency option on the notice. Honer stated he will follow up and make sure the Commission is following open meetings laws in a way that allows notice for change from in-person to zoom meetings.

14. Discussion and Action on Staff Services Agreement with Southwestern Wisconsin Regional Planning Commission – Honer, Admin. Anderson asked about the budgeted vs cost of accounting. Honer stated that SWWRPC's proposed contract amount did not increase the contracted management amount but did add the additional costs of accounting, which is less than what had been budgeted in the past.

> • Motion to approve 2022 Staff Services agreement with Southwestern Wisconsin Regional Planning Commission. Storti/Huttenburg. Passed Unanimously.

#### **15.** Discussion and Possible Action on 2022 Budget – Huttenburg, Treasurer and Honer, Admin.

#### • Motion to approve the 2022 Option C Budget. Huttenburg/Kannard.

Storti stated she is not in favor of option C because WSOR pays the real estate taxes. Huttenburg stated the he is in favor of the balanced budget and he is in favor of WSOR covering the administrative costs because it looks better to the Counties that their money is going 100% to projects. Huttenburg also stated he believes it is wash in both situations of changing the lease vs changing the capital expenditure and he believes it looks better to have all administrative expenses paid by WSOR because they will receive more in grants. Huttenburg added that WSOR pays the real estate taxes in Illinois regardless.

Lucht stated that it is not necessarily a wash because there are administrative costs that are not necessarily directly related to the operation of the railroad. Lucht stated that legal expenses have increased substantially since 2014. Krueger questioned why we are paying for two attorneys and he agrees it would be good to have a clean distinction between the administrative costs and capital costs. Mace asked why the Commission has two

#### WRRTC JULY 2021 MEETING MINUTES - DRAFT FOR APPROVAL

attorneys. Honer clarified that the Commission does not pay both attorneys for the same work. Honer and all expenses of the Commission benefit the operation of the railroad, there is no administrative or legal cost that does not benefit all parties - WRRTC, WisDOT, and WSOR. Honer stated that specifically the Commission's legal counsels are a resource that all parties benefit from.

Lucht stated the East Wisconsin Consortium RTC pays approximately \$1500/yr in legal fees. Stern stated the East Wisconsin Consortium does not have the same responsibilities as the WRRTC. Polyock stated he has received some push back from the County and would like to see all of the County's contribution go towards the capital projects. Lucht stated he agrees with the distinction between administrative and capital costs but does not believe WSOR should have a 25% increase in its lease because of the increase of legal costs. Honer stated budgeted legal costs can be lowered and pointed out that the majority of issues have come from private crossing agreement issues. Sweeney asked Polyock if the Hillside Rd. bridge is expected to be a significant legal issue. Polyock stated he does not expect it to be a major issue.

#### • Motion to postpone. Krueger/Podzilni. Passed Unanimously.

#### **16.** Consideration and Action for a letter of support and capital funding of Janesville Bridge project in support of WisDOT RAISE Grant Application- *Stern*, *WisDOT*.

Stern stated the project is similar to what was being proposed in the INFRA grant the Commission submitted a letter of support for and was not awarded to WisDOT. Stern stated the scope has changed somewhat but the new proposal would have WisDOT, WRRTC, and WSOR having more control over the structure as opposed to what was originally proposed.

Motion to approve letter of support and capital funding of \$370,745. Mace/Kuhnke. Passed Unanimously.

#### 17. Adjournment.

• Motion to Adjourn at 12:17 am - Cornford/Kannard. Passed Unanimously.

#### APPLICATION / PERMIT TO CONSTRUCT, OPERATE AND MAINTAIN UTILITY FACILITIES ON WISCONSIN RIVER RAIL TRANSIT COMMISSION PROPERTY IN ILLINOIS

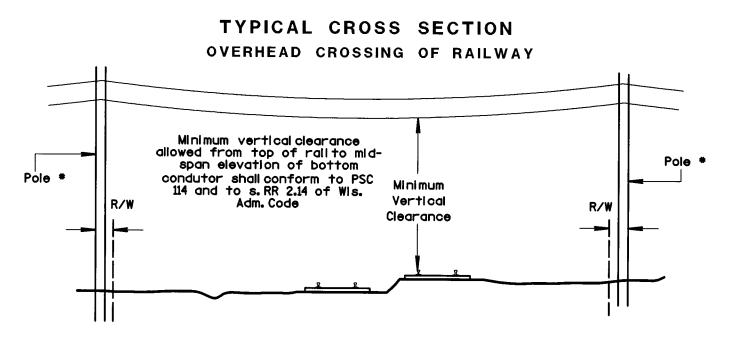
Local Description – Quarter Section, Township, Range, etc. Attach one copy of the representative Proposed Work Location:						
	or sketch that clearly shows location	O City O To	wn 🛚 Village			
NW 1/4 , SEC 25, TOWNSHIP 46N, RANGE 8E, 3RD PRINCIPLE MERIDIAN, RICHMOND TOWNSHIP, MCHENRY COUNTY, RICHMOND						
LAT: 42.44070900, LONG: -88.24746800					Grove, IL	
NEW AERIAL CROSSIN LOCATION: WINN RD	NG FROM POLE #: 382251020 TO POLE #					
Applicant Name a	nd Address:			County:		
Commonweal	th Edison Company			McHenry Construction	Start Date:	
3 Lincoln Cen				August 1,		
Oakbrook Ter	race, IL 60181				Completion Date:	
				Decembe	r 17, 2021	
		UTILITY INFORMATION				
		Mc	onica Burgin			
			(Utility Owner Auth	orized Represe	ntative) (Date)	
		Ser	nior Real Estate R	•	/e	
		63	0-437-2606	(Title)		
	(Utility Owner Telephone Number	)	۲)	Telephone Num	ıber)	
Type of facility:			Type of Construct	ion:	Direction:	
O Gas	O Telephone / Communication	O Sanitary Sewer	O Underground		O Transverse	
O Petroleum	O CATV	O Storm Sewer	🛿 Overhead		O Longitudinal	
O Electric	O Water	Other: Utility fiber cros	sing			
Method of Installa Aerial installation p	ation: ulling fiber along strand attached to pole	s.				
	nd agreed that approval is subject to mal agencies, which may be more re		nce with pertinent sta	atutes, as well a	as any rules and regulations	
	e used? If yes, calculate and submit nin 10 days after the utility facility ha			nd then comple	te and submit the affidavit	
🗆 Yes 🗵 No						
by follow-up inspe	fee in the amount of \$300.00 accom ctions needed for correction or cha e all checks payable to- Wisconsin R	nges shall be paid by applica	ant within 30 days afte	•		
		PERMIT APPROVA	-			
The foregoing app	lication for utility installation or mo	dification is approved by sig	nature of the authoriz	zed representa	tives listed below.	
Railroad:			Approved			
Commission Chair:			Approved			
Commission Secretary:			Approved			
Wisconsin	River Rail Transit Commission Admi	nistrator	Permit Number	ls	suance Date	

#### **PLAN VIEW** Drawing or Sketch for Overhead Crossing of Railway

Provide information in accordance with TRANS 29.04(5)

Proposed Work Location							
City Town	X Village of <u>Spring Grove, IL</u>	Section	25	, Town	46	North, Range _	8E

#### See attachment.



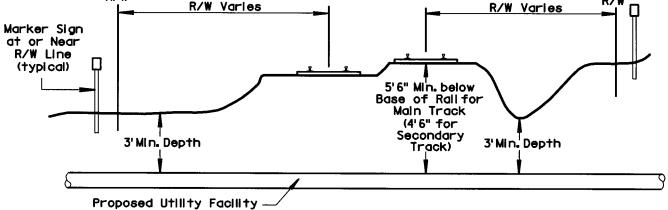
Refer to Trans 29.14 (2) for minimum overhead electric power or communication circuit installation requirements.

#### PLAN VIEW Drawing or Sketch for Utility Crossing (Uncased) Under Railway

Provide information in accordance with TRANS 29.04(5)

Proposed Work Location			
City Town Village of	Section	, Town	_North, Range





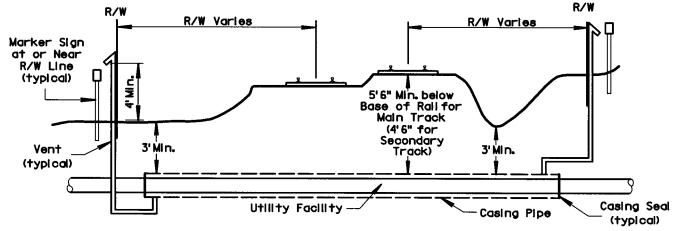


#### **PLAN VIEW** Drawing or Sketch for Utility Crossing (w/Casing) Under Railway

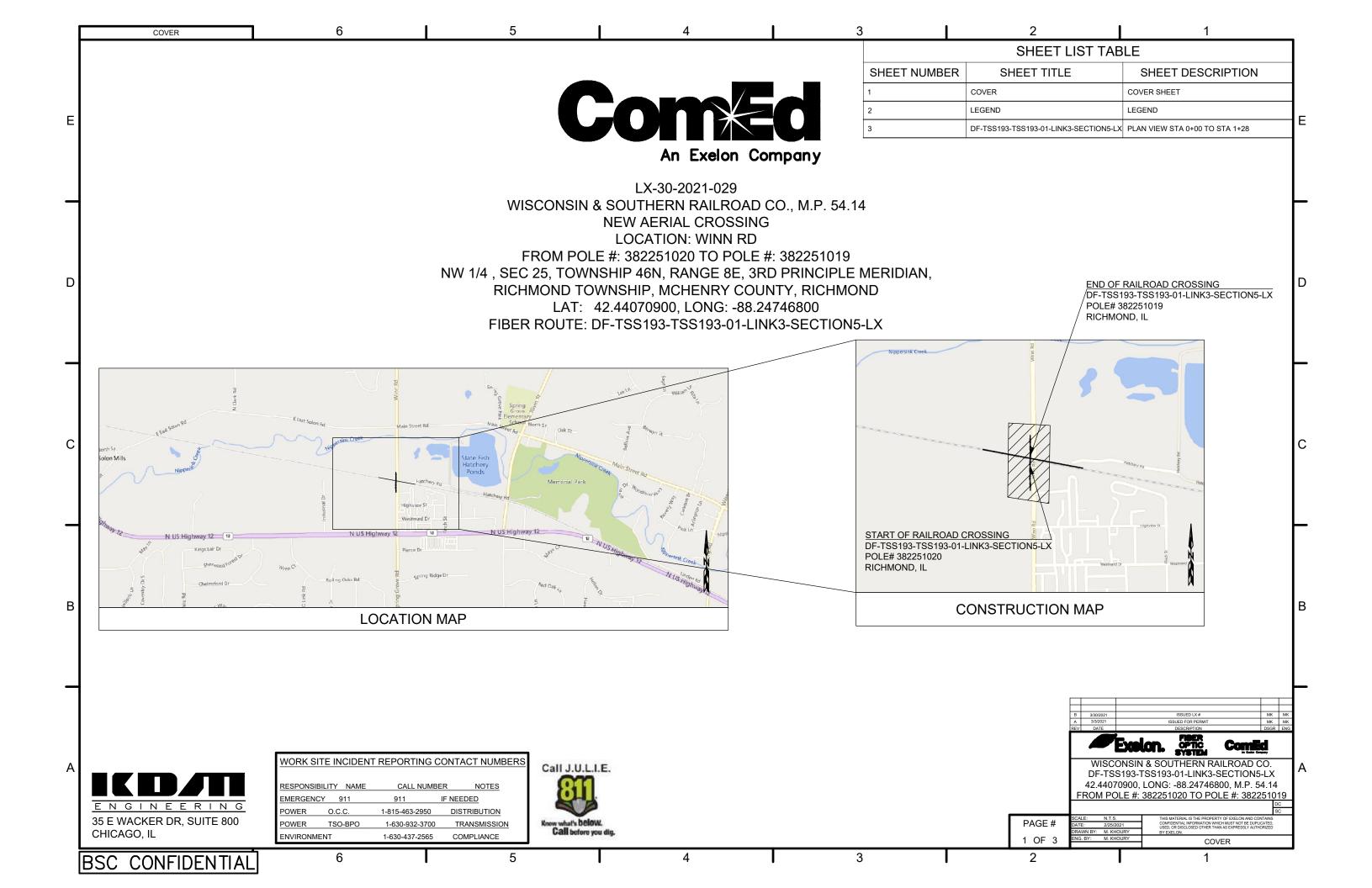
Provide information in accordance with TRANS 29.04(5)

Proposed Work Location		
City Town Village of	Section, Town	North, Range

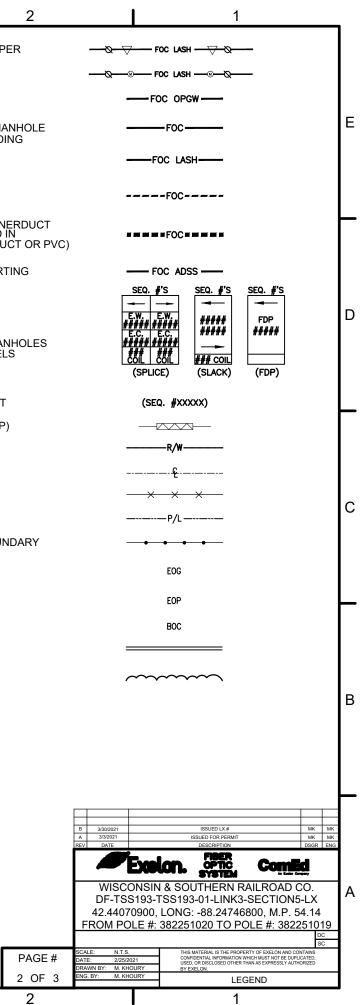


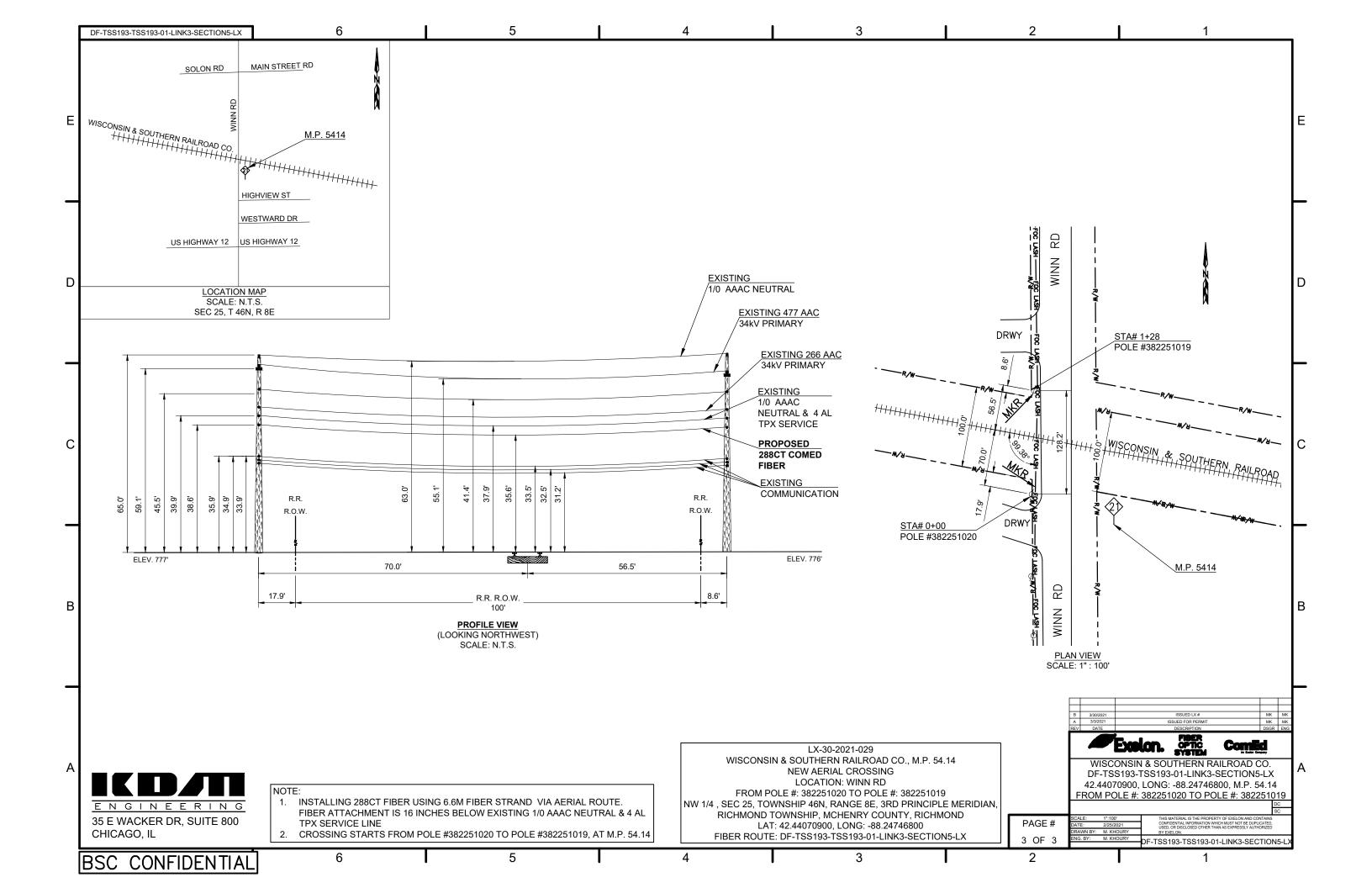


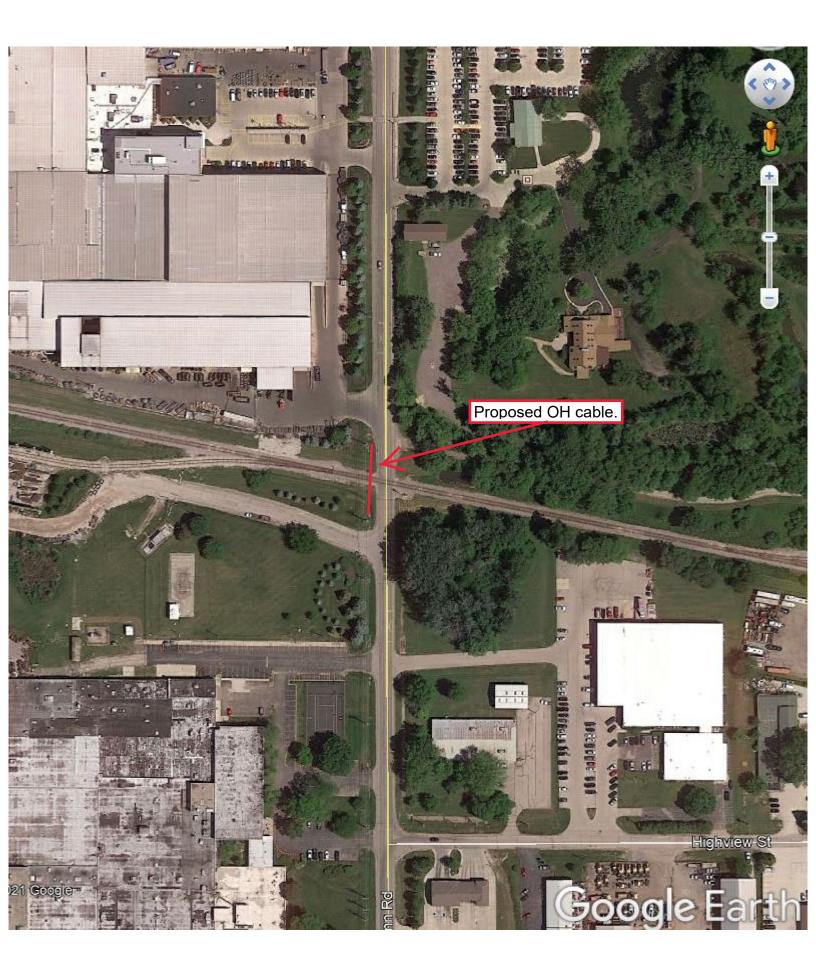




TREE     Image: Street sign     Street sign     Street sign     Call in Nuber Route of the subscreet of th	[	LEGEND	6	5	4	3
POLE MARKAGER     Uncomparison     Uncomparison     E     EXAMPLE OF HELLING       THE INTAKE     Control of the Control     Control of the Control     Control of the Control     Control of the Control       THEE     Control of the Control       THEE     Control of the Control       THEE     Control of the Control     C	Ī					
INTERINATION     INTERNATION     INT				OUT OF SIGHT LOCATE WIRE PEDESTAL	$\boxtimes$	
E       CUNNET       FILE       CONCEPT       C				GROUND ROD &	11 =TBON-TYP-025	
BNDDE     EOND TO VENTIAL     WICHMAIL TOXALDER NUMBER     USED ALTRAL COB       TREE     STREET BION     DITCH     BOND TO VENTICAL WIRE     USED ALTRAL COB       STREET BION     DITCH     DITCH     SUBSTATION COLLE TRUCK BLACK BLAC	F		2P	VERTICAL PLACEMENT		CABLE IN
TREE     Image: Construct wine     Image: Construct					MGN // =TBON-TYP-053	CONCRETE ENCASED CONDUIT, MAN CONDUIT OR PLACED IN BUILDIN
B     STREET SIGN     C     BALEROAD     CABLE IN INDER BORNED IN PROVINCE       B     STREET SIGN     C     DITCH     SUBSCRIPTION CABLE IN INDER BORNED IN PROVINCE       C     STREET SIGN     CABLE IN INDER BORNED IN PROVINCE     SUBSCRIPTION CABLE IN INDER BORNED IN PROVINCE       D     MANHOLES     DIXOTO     STORM SEVER     SUBSCRIPTION CABLE IN INDER BORNED IN PROVINCE       UTILITY PEDESTRA     M     TELEPHONE LINE     SECURITIAL FRANCE       WATER METER     MATERIA     WATER LINE     SECURITIAL FRANCE       WATER METER     MATERIA     WATER LINE     SECURITIAL FRANCE       WATER METER     MATERIA     WATER LINE     SECURITIAL FRANCE       VIENTIAND CABLE IN MARKER     WATER LINE     SECURITIAL FRANCE       WATER METER     MATERIA     WATER LINE     SECURITIAL FRANCE       WATER METER     WATER LINE     SECURITIAL ATA NO     SECURITIAL ATA NO       MARKER     WATER LINE     SECURITIAL ATA NO     SECURITIAL ATA NO       MARKER     WATER METER     WATER LINE     SECURITIAL ATA NO       MARKER     SUBSURFACE DRANT TILE     T     SECURITIAL ATA NO       MARKER     SUBSURFACE DRANT TILE     T     SECURITIAL ATA NO       MARKER     SUBSURFACE DRANT TILE     T     SECURITIAL ATA NO       MARKER		BRIDGE			-	LASHED AERIAL CABLE
ALL ROLL OF A CALLE IN UNDER SOUND HERE     FIRE FLORENT CALLE IN UNDER SOUND HERE     FIRE FLORENT CALLE IN UNDER SOUND HERE     SUBSISTATION CALLE IN UNDER SOUND HERE HERE     SUBSISTATION CALLE IN UNDER SOUND HERE     SUBSISTATION CALLE IN UNDER SOUND HERE HERE     SUBSISTATION CALLE IN UNDER SOUND HERE     SUBSISTATION CALLE IN UNDER SOUND HERE     SUBSISTATION CALLE IN UNDER SOUND HERE     SUBSISTATION CALLE     SUBSIS		TREE	<b>{</b> • <b>}</b>	BOND TO VERTICAL WIRE	MGNU // =TBON-TYP-053	
FIRE HYDRANT     Image: Control of the c		STREET SIGN				
D     STREET LIGHT     CAS LINE     ALL DIFLECTRIC SELF SUPI       D     MANHOLES     COVY     STORM SEVER     T       SECTION MARKER     SANTARY SEVER     T     SECUENTIAL #S A       UTLITY PERSITAL     TELEPHONE LINE     T     SECUENTIAL #S A       WATER METER     WATER LINE     C     SECUENTIAL AT AN OB.       VARENTON DIRER SPLICE     VURDERROUND ELECTRIC     ->e     GALVANZED ROMPER       VINDERROUNDER     UNDERROUND ELECTRIC     ->e     GALVANZED ROMPER       C     TELEPHONE MARKER     NUNDERROUND ELECTRIC     ->e     GALVANZED ROMPER       C     TELEPHONE MARKER     NUNDERROUND ELECTRIC     ->e     CONTENTION DATE       C     TELEPHONE MARKER     NUNDERROUND ELECTRIC     ->e     CONTENTION DATE       C     TELEPHONE MARKER     NUNDERROUND ELECTRIC     ->e     CONTENTION TO NOTE       C     RAMARKER     NUNDERROUND ELECTRIC     ->e     CONTENTION TO NOTE       C     TELEPHONE MARKER     NUNDERROUND ELECTRIC     ->e     CONTENTION TO NOTE       C     RAMARKER     NUNDERROUND ELECTRIC     ->e     CONTENTION TO NOTE       C     TELEPHONE MARKER     NUNDERROUND ELECTRIC     ->e     CONTENTION TO NOTE       C     TELEPHONE MARKER     NUNDERROUND ELECTRIC     ->e				DITCH		CABLE IN UNDERGROUND HDPE INNE (BURIED, BORED OR PLACED IN SUBSTATION CABLE TROUCH ON ADDING
D     MANHOLE     C/0/W     STORM SEVER			$\land$	GAS LINE	G	
D     HANDHOLES     COUNTY     STORM SMERK     Image: County     Storm Smerk		MANHOLE				ALL DI-ELECTRIC SELF SUPPORTI
SECTION MARKER     SANITARY SEVER     32	Б	HANDHOLES		STORM SEWER	SIM	
UTILITY REDESTAL     Image: Constraint of the constraint o		SECTION MARKER	1011	SANITARY SEWER	SSBT	SEQUENTIAL #'S AT
GAS METER     WATER LINE     SEQUENTIAL AT AN OB.       PROPOSED FIERS SPLICE     OVERHEAD ELECTRIC     OVER       VIBRATION DAMPER     UNDERGROUND ELECTRIC     USE       CABLE MARKERS     SUBSURFACE DRAIN TILE     I.       CABLE MARKER     SUBSURFACE DRAIN TILE     I.       CHIEFNONE MARKER     BREAK LINE     CONTENUE       DRAIN     CONDENSE ORANITON ON PRINT     FROE LINE       DRAIN     CONDENSE ORANITON ON PRINT     FROE CONTENT       CHY COUNTY OR STATE D     CONTON PRINT     CITY, COUNTY OR STATE D       DRAIN     CITY, COUNTY OR STATE D     CONCRETE SIDE       PRAILERAD SIGNALISION     ©     EDGE OF PAVEMENT       DRAIN     CONCRETE SIDE     CONCRETE SIDE       POLE (UV & ANCHOR     Ø     EDGE OF PAVEMENT       DROW R     Ø     EDGE OF PAVEMENT       B     MARKER POST SIGN     JKR       SIGNAL INDUCTION POINT     SE     SIGNAL INDUCTION POINT       SIGNAL INDUCTION POINT     SE       SIGNAL INDUCTION POINT     SE <td></td> <td>UTILITY PEDESTAL</td> <td></td> <td>TELEPHONE LINE</td> <td>TELE</td> <td>SLACK &amp; SPLICE HANDHOLES &amp; MAN &amp; FIBER DISTRIBUTION PANELS</td>		UTILITY PEDESTAL		TELEPHONE LINE	TELE	SLACK & SPLICE HANDHOLES & MAN & FIBER DISTRIBUTION PANELS
GAS METER     SEQUENTIAL AT AN OB.       PROPOSED FIBER SPLICE     VIERATION DAMPER     GALVANZED IRON PIER       VIERATION DAMPER     UNDERGROUND ELECTRIC     VIERATION DAMPER       GAS MARKER     Interpretation     CENTERLINE       GAS MARKER     Interpretation     CENTERLINE       RULPONDA MARKER     Interpretation     CENTERLINE       DRAIN     ZZZZ     PROPERTY LINE       VIERATION DISTANLISION     Interpretation     CITY, COUNTY OR STATE I       RAILROD SIGNALISION     Interpretation     EDGE OF GRAVEL       VIERATION DRAFT     Interpretation     EDGE OF PAVEMENT       TOWER     Interpretation     EDGE OF PAVEMENT       POLE GUY & ANCHOR     Interpretation     FOLIAGE AND BUSHE       B     MARKER POST SIGN     INDER       SIGNAL INDUCTION POINT     INDER       SIGNAL INDUCTION P		WATER METER	•	WATERLINE		
VIBRATION DAMPER     C     C     C     C     C     C     RIGH-OP/MATION     C     RIGH-OP/MATION     C     C     RIGH-OP/MATION     C     C     RIGH-OP/MATION     C     C     C     RIGH-OP/MATION     C     C     C     RIGH-OP/MATION     C     C     C     C     C     C     RIGH-OP/MATION     C     C     C     C     C     RIGH-OP/MATION     C     C     C     C     C     RIGH-OP/MATION     C     C     C     C     C     C     RIGH-OP/MATION     C <td></td> <td></td> <td></td> <td></td> <td>"</td> <td>SEQUENTIAL AT AN OBJECT</td>					"	SEQUENTIAL AT AN OBJECT
HELLIMARK AERIAL CABLE MARKERS     Image: Comparison of the comparison of th			$\nabla$	OVERHEAD ELECTRIC	OHE	GALVANIZED IRON PIPE (GIP)
GAS MARKER     Image: Construction of the construction of th		HELLIMARK AERIAL	•	UNDERGROUND ELECTRIC		RIGHT-OF-WAY LINE
C     RW MARKER     Image: Condensed Real Line				SUBSURFACE DRAIN TILE	TL	CENTERLINE
Image: Constraint of the constr		TELEPHONE MARKER		BREAKLINE		FENCE LINE
B     DRAIN     ZZZZ     CITY, COUNTY OR STATE 1       POLE, GLY & ANCHOR     S     EDGE OF GRAVEL       POLE, GLY & ANCHOR     Ø     EDGE OF PAVEMENT       POLE, GLY & ANCHOR     Ø     BACK OF CURB       TBON MARKER POST SIGN     INNEER     FOLLAGE AND BUSHE       B     MARKER POST SIGN     INNEER       SIGNAL INJUCTION POINT     SP     SP       SIGNAL SUPE     OVERHEAD SPLICE     INNEER       SPLICE BOX/PIT     INNEER     INNEER	C	R/W MARKER		(CONDENSED INFORMATION ON PRINT THAT WOULD OTHERWISE RUN OFF PRINT)		PROPERTY LINE
STEEL POLE     S     EDGE OF GRAVEL       TOWER     I     EDGE OF PAVEMENT       POLE_GUY & ANCHOR     Ø     BACK OF CURB       TO BE SET     FIBER OPTIC CROSSING     TOC       TBON MARKER POST SIGN     IKR     CONCRETE SIDEWAL       B     MARKER POST SIGN     IKR       SIGNAL INDUCTION POINT     SIP     SIP       OVERHEAD SPLICE     Image: And Paulice     Image: And Paulice       SPLICE BOX/PIT     Image: And Paulice     Image: And Paulice		DRAIN		,		CITY, COUNTY OR STATE BOUND
TOWER     EDGE OF PAVEMENT       POLE, GUY & ANCHOR TO BE SET     Ø       FIBER OPTIC CROSSING     —noc—       TBON MARKER POST SIGN     MKR       SIGNAL INDUCTION POINT     SIP       SPLICE BOX/PIT     DOX		RAILROAD SIGNAL/SIGN				EDGE OF GRAVEL
B     INVER     INVER       POLE_GUY & ANCHOR TO BE SET     INVER       FIBER OPTIC CROSSING     -roc-       TBON MARKER POST SIGN     INVER       MARKER POST SIGN     INVER       SIGNAL INDUCTION POINT     SIP       SIGNAL INDUCTION POINT     SIP       OVERHEAD SPLICE     INVER		STEEL POLE				
B     Image: Sign of the set						
B     TBON MARKER POST SIGN     MR       B     MARKER POST SIGN     MKR       Signal induction Point     SIP       Signal induction Point     SIP       OVERHEAD SPLICE     SPL       Splice BOX/PIT     DOX		TO BE SET	Ø			
B     MARKER POST SIGN     STATION NUMBER       B     MARKER POST SIGN     MKR       SIGNAL INDUCTION POINT     SIP       3M PASSIVE LOCATE DEVICE     V       OVERHEAD SPLICE     V       SPLICE BOX/PIT     DOX		FIBER OPTIC CROSSING				CONCRETE SIDEWALK
A		TBON MARKER POST SIGN				FOLIAGE AND BUSHES
SIGNAL INDUCTION POINT   3M PASSIVE LOCATE DEVICE   OVERHEAD SPLICE   SPLICE BOX/PIT	в	MARKER POST SIGN	MKR			
3M PASSIVE LOCATE DEVICE   OVERHEAD SPLICE   SPLICE BOX/PIT			SIP			
A			$\mathbf{\hat{v}}$			
A		OVERHEAD SPLICE				
	Γ		IBOX			
	,					
	A					
35 E WACKER DR, SUITE 800						F
CHICAGO, IL						
BSC CONFIDENTIAL 6 5 4 3	Ī	BSC CONFIDENTIAL	6	5	4	3

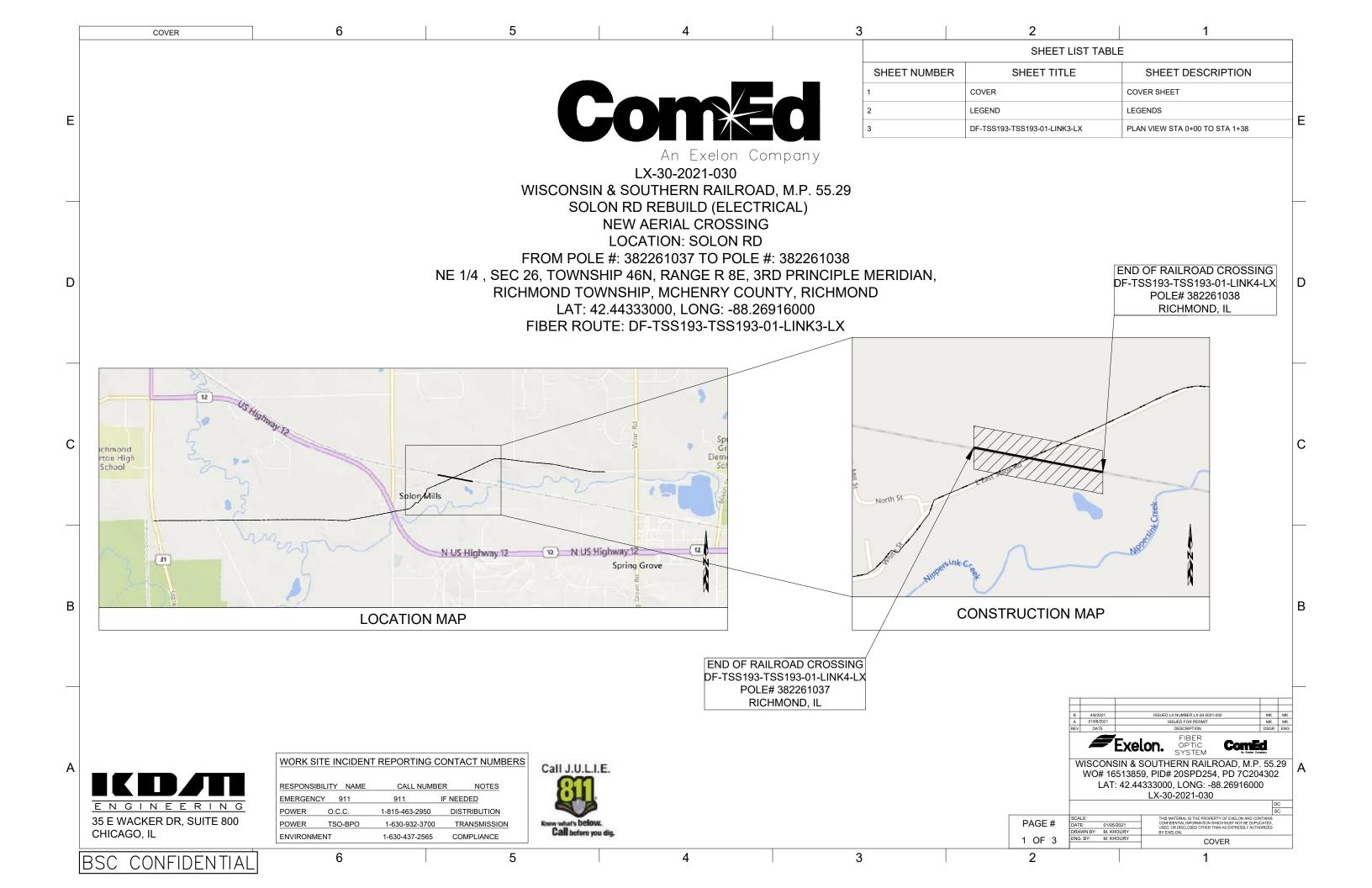




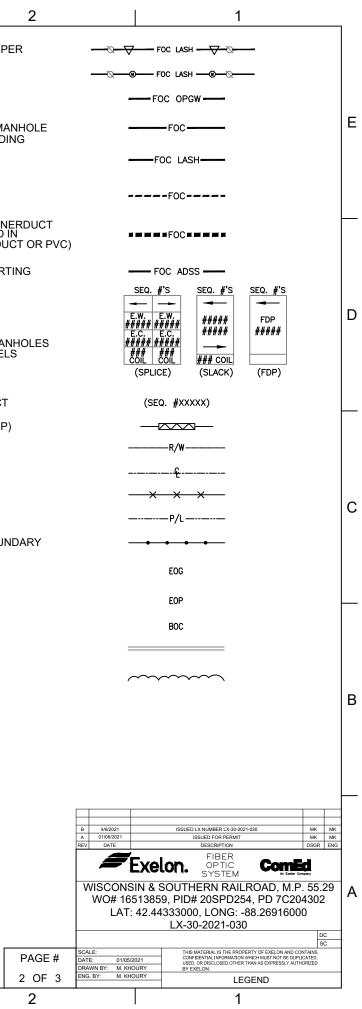


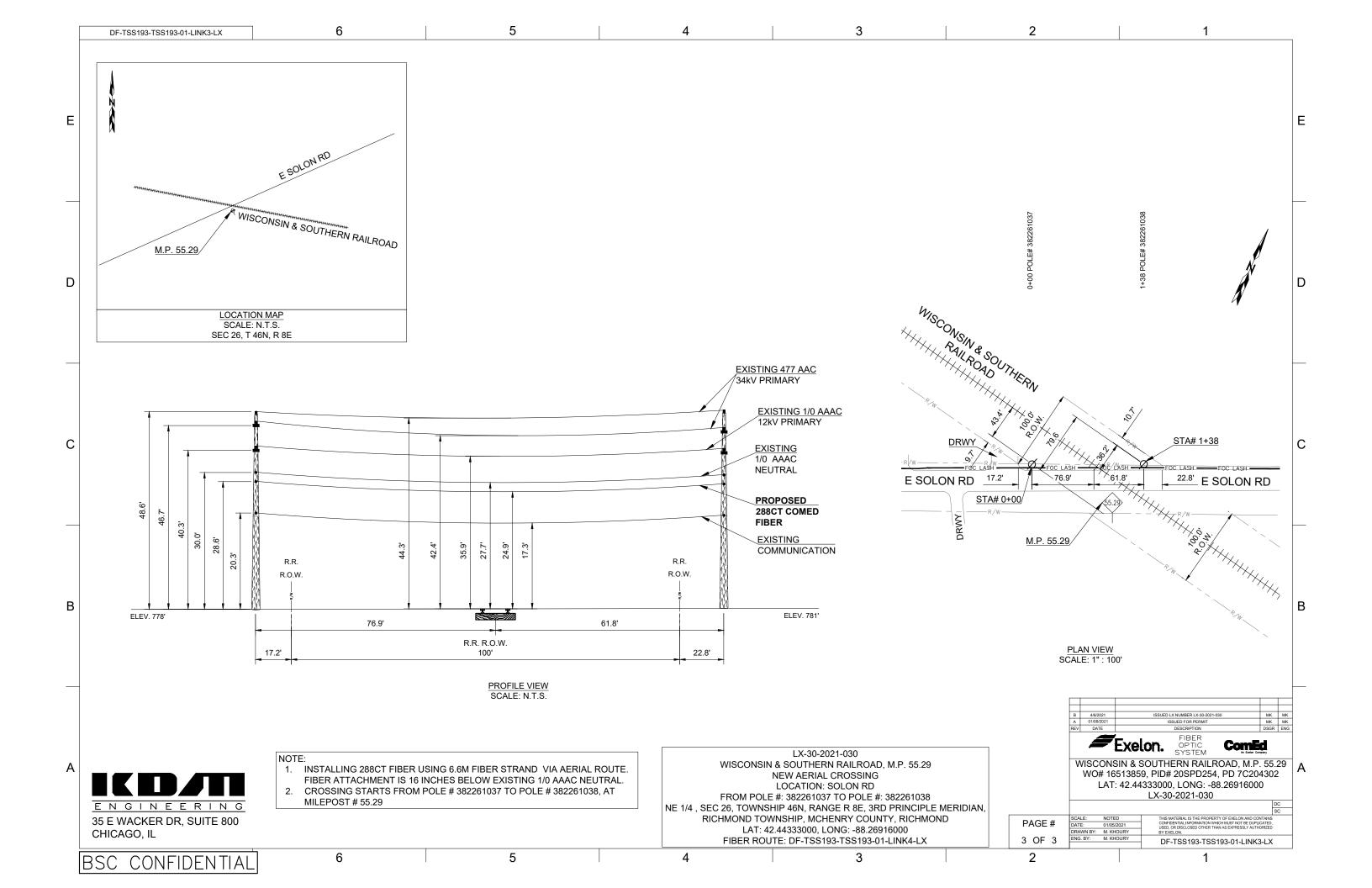
#### APPLICATION / PERMIT TO CONSTRUCT, OPERATE AND MAINTAIN UTILITY FACILITIES ON WISCONSIN RIVER RAIL TRANSIT COMMISSION PROPERTY IN ILLINOIS

Local Description – Quarter Section, Township, Range, etc. Attach one copy of the representative site plan, drawing or sketch that clearly shows location(s), and compliance with Trans 29 NE 1/4 , SEC 26, TOWNSHIP 46N, RANGE R 8E, 3RD PRINCIPLE MERIDIAN, RICHMOND TOWNSHIP, MCHENRY COUNTY, RICHMOND LAT: 42.44333000, LONG: -88.26916000 NEW AERIAL CROSSING FROM POLE #: 382261037 TO POLE #: 382261038 LOCATION: SOLON RD					York Location: own 🕲 Village nd, IL
Applicant Name a	and Address:			County: Mo	CHenry
3 Lincoln Cer	lth Edison Company iter, 4th Floor rrace, IL 60181			n Start Date: 8/1/2021 n Completion Date: 4/2/2022	
		UTILITY INFORMATION	N	1	
		Мо	nica Burgin		
			(Utility Owner Auth	orized Repres	entative) (Date)
		Ser	nior Real Estate R	Representati	ve
		630	0-437-2606	(Title)	
	(Utility Owner Telephone Number	·)	(*	Telephone Nur	nber)
Type of facility:			Type of Construct	tion:	Direction:
O Gas	O Telephone / Communication	O Sanitary Sewer	O Underground		O Transverse
O Petroleum	O CATV	O Storm Sewer	Overhead 🛛		O Longitudinal
Ø Electric	O Water	O Other:			
Method of Install Aerial installatio	ation: In pulling fiber along strand attached	l to poles.			
of other jurisdiction Is AFFADAVIT to b	nd agreed that approval is subject to onal agencies, which may be more re re used? If yes, calculate and submit	estrictive. fee to WRRTC as required p	er Trans 29.07(03) ar		
section below wit	hin 10 days after the utility facility h	as been installed or modified	d.		
by follow-up inspe	fee in the amount of \$300.00 accon ections needed for correction or cha ke all checks payable to- Wisconsin F	nges shall be paid by applicativer Rail Transit Commission	int within 30 days aft า.		
The foregoing app	plication for utility installation or mo	<b>PERMIT APPROVA</b> dification is approved by sign		zed representa	atives listed below.
Railroad:			Approved		
Commission Chair			Approved		
Commission Secre	etary:	Approved			
Wisconsin	River Rail Transit Commission Admi	nistrator	Permit Number	ls	ssuance Date



[	LEGEND	6	5	4	3
	POLE	Q			
	POLE W/ANCHOR	$\otimes \rightarrow$	OUT OF SIGHT LOCATE WIRE PEDESTAL	図	EXAMPLE OF VIBRATION DAMPE
	TILE INTAKE	$\otimes$	GROUND ROD &	=TBON-TYP-025	EXAMPLE OF HELLIMARK
	MILE POST MARKER	<b>P</b>	VERTICAL PLACEMENT		
Е	CULVERT	$\rightarrow$	BOND TO NEUTRAL	MGN () =TBON-TYP-053	CABLE IN CONCRETE ENCASED CONDUIT, MAN CONDUIT OR PLACED IN BUILDIN
	BRIDGE	Ĭ	(MGN-MULTI GROUNDED NEUTRAL)	Mert	
	TREE	$\bigcirc$	BOND TO VERTICAL WIRE	MGNY // =TBON-TYP-053	
		$\bigcup$	RAILROAD		DIRECT BURIED CABLE
	STREET SIGN	Q L	DITCH	D\L	CABLE IN UNDERGROUND HDPE INNE (BURIED, BORED OR PLACED IN SUBSTATION CABLE TROUGH, QUAD DUC
	FIRE HYDRANT	-0			SUBSTATION CABLE TROUGH, QUAD DUC
	STREET LIGHT		GAS LINE	G	ALL DI-ELECTRIC SELF SUPPORTI
	MANHOLE	□ ⊙(R/W) □(DUCT)	STORM SEWER	STM	
D	HANDHOLES	_	SANITARY SEWER		
	SECTION MARKER				SEQUENTIAL #'S AT SLACK & SPLICE HANDHOLES & MANH & FIBER DISTRIBUTION PANELS
	UTILITY PEDESTAL WATER METER		TELEPHONE LINE	TELE	& FIBER DISTRIBUTION PANELS
	GAS METER		WATER LINE	W	
	PROPOSED FIBER SPLICE		OVERHEAD ELECTRIC	OHE	SEQUENTIAL AT AN OBJECT
	VIBRATION DAMPER HELLIMARK AERIAL	$\nabla$			GALVANIZED IRON PIPE (GIP)
	CABLE MARKERS GAS MARKER		UNDERGROUND ELECTRIC	0GE	RIGHT-OF-WAY LINE
	TELEPHONE MARKER		SUBSURFACE DRAIN TILE	TL	CENTERLINE FENCE LINE
С	R/W MARKER		BREAK LINE (CONDENSED INFORMATION ON PRINT		
	DRAIN		THAT WOULD OTHERWISE RUN OFF PRINT)	11	PROPERTY LINE CITY, COUNTY OR STATE BOUND
	RAILROAD SIGNAL/SIGN	®			
	STEEL POLE	S			EDGE OF GRAVEL
	TOWER	X			EDGE OF PAVEMENT
	POLE, GUY & ANCHOR	ø-			BACK OF CURB
	TO BE SET FIBER OPTIC CROSSING	FOC			CONCRETE SIDEWALK
	TBON MARKER POST SIGN				FOLIAGE AND BUSHES
В		MKR			
	MARKER POST SIGN				
	SIP SIGNAL INDUCTION POINT				
	3M PASSIVE LOCATE DEVICE	, Ó			
_	OVERHEAD SPLICE				
	SPLICE BOX/PIT	BOX			
А					
	ENGINEERING				
	35 E WACKER DR, SUITE 800				
	CHICAGO, IL				
	BSC CONFIDENTIAL	] 6	5	4	3



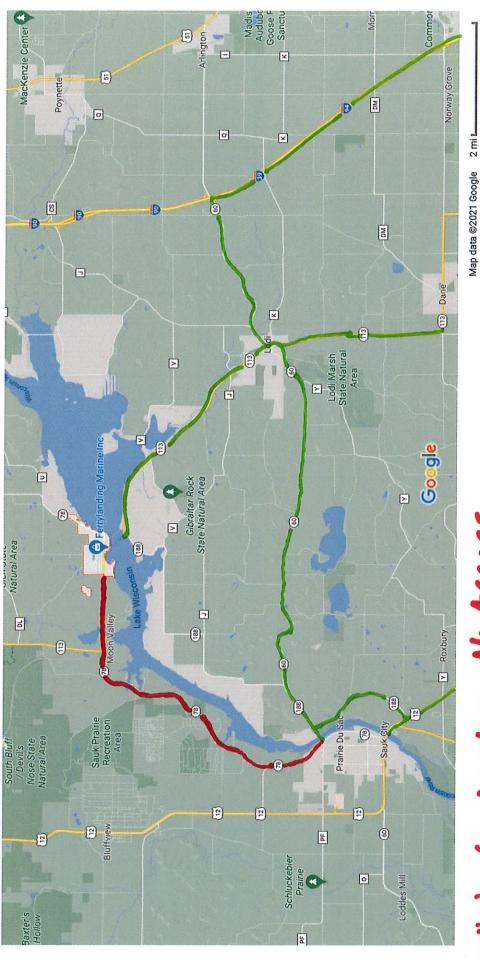


#### Wisconsin River Rail Transit Commission Proposed 2022 Budget

Option E: 1) Commitment is \$370,745 (\$108,000 in 2021 and \$262,745 in 2022), 2) WSOR lease increases \$5,000, and 3) Legal budget lowered \$2.000.

8/6/2021 **Option E** 2021 2022 Budget 2020 2021 Budget Change Actual Budget Current % Current **County Contributions** Rail Project-WRRTC Counties, 9 X \$30,000 270.000 270.000 270.000 100% 270.000 100% Crawford recovery 5,000 5,000 5,000 5,000 \_ **Other Income:** Wisconsin Southern Lease 50,000 50,000 25,000 50% 55,000 5,000 Other Leases: \_ Natural Gas Pipeline 25 25 -0% 25 Nutrien 240 0 240 -240 240 N. Illinios Gas -NICOR 80 80 80 100% 80 -Permits 7,775 1,800 1,300 72% 1,800 Interest 4,438 1,000 77 8% 500 (500)Reimbursement-McHenry Co Railroad Taxes 47,186 48,000 38.055 79% 48.000 \_ Reimbursement-McHenry Co Real Estate Taxes 4,336 4.400 4,368 99% 4.400 Reimbursement-Lake County Real Estate Taxes 4,015 4,100 0% 4,100 \_ **Total Income** 393,095 384,405 344,121 90% 389,145 4,740 **Operating Expenses:** \_ 100 General Expense 5 98 98% 100 Management Contract 27,500 27,500 15,250 55% 30,500 3.000 Project Management 1,000 0% 1,000 Accounting Services 5,032 4,000 2,278 57% (4,000)Audit Services 4,950 5,500 4,000 73% 4,900 (600)Legal Services 4,665 12,006 12,000 39% 10,000 (2,000)16,326 Insurance 15,553 15,800 103% 16,400 600 Taxes-McHenry Co Railroad Tax 47,186 48,000 38,055 79% 48,000 \_ Taxes-McHenry County Real Estate Tax 4,336 4,400 99% 4,400 4,368 Taxes-Lake County Real Estate Tax 4,015 4,100 0% 4,100 **Capital Expenses:** Sauk Bridge Loan Payments 22,100 154,000 154,445 100% (154,000)\_ Rail Project 244,500 161,745 108,000 0% 269,745 **Total Expenses** 387,183 384,400 239,485 62% 389,145 4,745 5,912 104,636 -Net Income 5 0

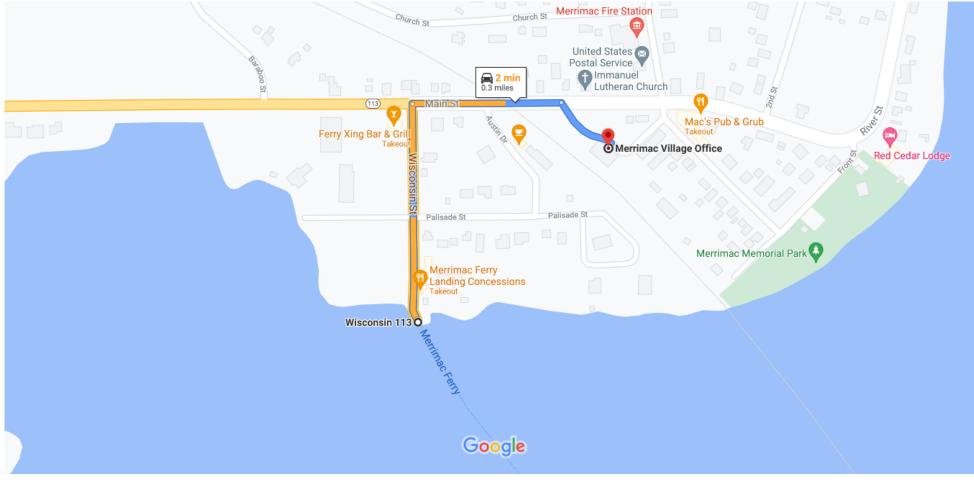
# Google Maps Merrimac



- Under Construction - No ACCOS

#### Google Maps WI-113, Merrimac, WI 53561 to Merrimac Village Office

#### Drive 0.3 mile, 2 min



Map data ©2021 200 ft ■\_\_\_\_\_